

Ware Neighbourhood Plan 2021-2033



Pre-Submission Version for consultation at Regulation 14

December 2021

Foreword

[include an overarching introduction from the Chair of the group, setting the scene, thanking those involved and encouraging the community to respond to the consultation on the draft plan]

Contents

1	INTRODUCTION	5
	The Planning Policy Context	7
	Community engagement	8
	Sustainability of the Neighbourhood Plan	9
2	ABOUT WARE	10
	Challenges facing Ware	12
3	A VISION FOR WARE	13
	Vision for the Neighbourhood Plan	13
	Neighbourhood Plan Objectives	13
4	HOUSING	14
	Policy W1: Meeting the housing needs of Ware's population	14
5	CHARACTER, HERITAGE AND DESIGN	17
	Policy W2: Reflecting the character of Ware through high quality design	17
	Policy W3: Conserving heritage assets	24
	Policy W4: Design of shopfront signage	27
	Policy W5: Meeting the highest environmental standards	28
6	ECONOMIC DEVELOPMENT AND WARE TOWN CENTRE	31
	Policy W6: Retaining and enhancing the vitality and viability of Ware Town Centre	31
	Policy W7: A safe, attractive and welcoming public realm	33
	Policy W8: Small business and shared space support	37
	Policy W9: Supporting commercial premises and land	38
	Policy W10: Supporting SMEs, flexible start-ups, and homeworking	40
	Policy W11: Ware as a sustainable visitor destination	42
7	ENVIRONMENT AND GREEN SPACE	45
	Policy W12: Green and blue infrastructure and delivering biodiversity net gain	45
	Policy W13: Local Green Spaces	50
	Policy W14: Managing the environmental impact of development	53
8	TRANSPORT AND MOVEMENT	56

	Policy W15: Improving walking and cycling	56
	Policy W16: Mitigating vehicular impacts at junctions	62
	Policy W17: Maximising the potential for children to walk safely to school	64
	Policy W18: Electric vehicle charging	65
9	COMMUNITY FACILITIES	.66
	Policy W19: Improving provision of community facilities, including accessible toilet facilities and promoting shared, flexible spaces	
	Policy W20: Allotments and community growing spaces	67
10	IMPLEMENTATION AND PLAN REVIEW	.69
11	INFRASTRUCTURE IMPROVEMENTS AND PROVISION	.71
12	NON POLICY ACTIONS	.72
13	POLICIES MAPS	.73
14	GLOSSARY	.74
15	LIST OF FVIDENCE DOCUMENTS	.76

Appendix A – Local Green Space details

Appendix B – Venues currently offering shared space in Ware

Appendix C – Definition of accessible toilets

1 INTRODUCTION

- 1.1 This document is the Ware Neighbourhood Plan (WNP). It sets out planning and land-use policy for the neighbourhood area, over the period 2021 to 2033, sitting alongside and complementing the East Herts District Plan 2018. The Plan has been prepared in accordance with the Town & Country Planning Act 1990, the Planning & Compulsory Purchase Act 2004, the Localism Act 2011 and the Neighbourhood Development Planning Regulations 2012 (as amended).
- 1.2 East Hertfordshire District Council (EHDC), as the local planning authority, designated the neighbourhood area on 11 September 2018. The neighbourhood area shares much of its boundary with that of the Town Council, excluding the North and East Ware Site Allocation, as this is the focus of a separate masterplan. Figure 1.1 shows the neighbourhood plan area.
- 1.3 The document sets out planning policies only. Issues relating to highways fall beyond this scope, as they are dealt with by the Highways Authority (Hertfordshire County Council), although potential projects are captured in Section 12 of this document (Non-Policy Actions).
- 1.4 A Neighbourhood Plan Steering Group, comprising local councillors and volunteers from the community, was established by the Town Council to prepare the Plan. In consultation with the community and local businesses, it has established a vision and framework for the future of the designated area and set out how that vision will be realised through planning land use and development change over the plan period 2021 to 2033.
- 1.5 The Plan provides guidance to any interested parties wishing to submit planning applications for development within the designated area. It also sets out how land should be considered, in planning terms, locally.
- 1.6 The process of producing the plan has sought to involve the community as widely as possible and the different topic areas are reflective of matters that are of considerable importance in Ware. Within each section there is a summary of what each policy seeks to achieve and a justification, providing the necessary understanding of the policy and how it should be applied. The policies themselves are presented in the **blue** boxes and these will be used to determine planning applications. It is advisable that, to understand the full context for any individual policy, it is read in conjunction with the supporting text and evidence documents¹. Beneath each policy is a conformity reference, listing the policies in the EHDC District Plan and paragraphs of the National Planning Policy Framework (NPPF) that the policy conforms to.
- 1.7 The Plan also identifies projects that are not met through the planning system, but which are important to the well-being of the community. It is proposed that these projects will be met through community action supported by a range of organisations.
- 1.8 The Plan also sets out the Community Infrastructure Priorities and a framework for monitoring and implementation.

¹ These can be found on the Neighbourhood Plan website: https://www.wareneighbourhoodplan.com/

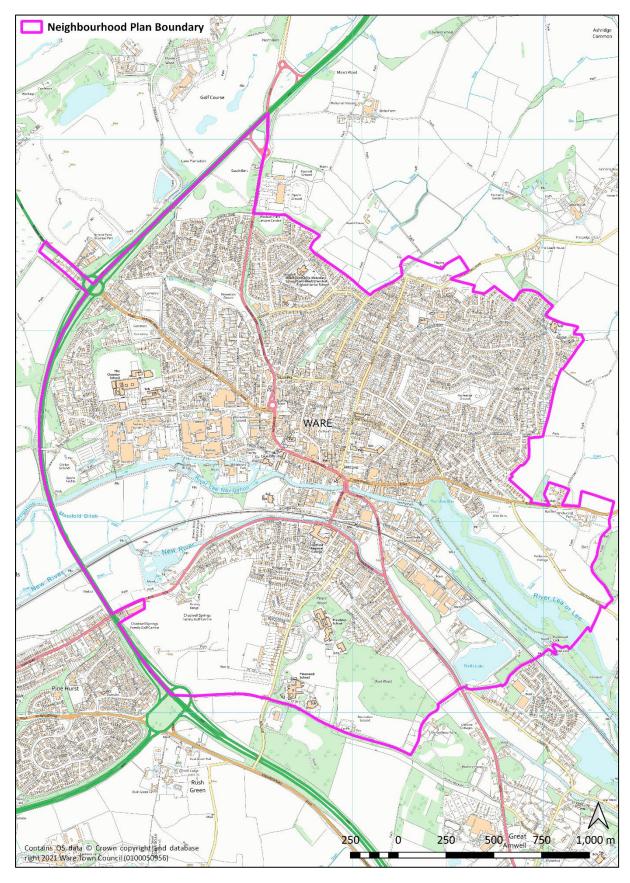



Figure 1.1: The Ware Neighbourhood Plan designated area

The Planning Policy Context

National Planning Policy

1.9 The WNP has been prepared in accordance with the revised NPPF published in February 2019, which states at paragraphs 29 and 30:

"Neighbourhood planning gives communities the power to develop a shared vision for their area. Neighbourhood plans can shape, direct and help to deliver sustainable development, by influencing local planning decisions as part of the statutory development plan. Neighbourhood plans should not promote less development than set out in the strategic policies for the area, or undermine those strategic policies².



Once a neighbourhood plan has been brought into force,

the policies it contains take precedence over existing non-strategic policies in a local plan covering the neighbourhood area, where they are in conflict; unless they are superseded by strategic or non-strategic policies that are adopted subsequently.

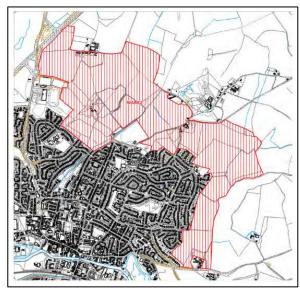
Local Planning Policy

- 1.10 The WNP policies are in general conformity with the strategic policies of the East Herts District Plan which, alongside the Minerals and Waste Local Plans for Hertfordshire, makes up the Local Development Plan.
- 1.11 The East Herts District Plan was adopted in 2018 and sets out the planning framework for the district covering the period from 2011 to 2033. It establishes a need for 18,458 new homes by 2033, which equates to 839 new homes per year, across the whole area. In addition, it supports the provision of 10,800 new jobs and provides for 19-20 hectares of new employment land, 3,000m² commercial floorspace and an additional 7,100m².



² Neighbourhood plans must be in general conformity with the strategic policies contained in any development plan that covers their area.

- 1.12 The District Plan categorises Ware as a Minor Town Centre and identifies it as the location for
 - an urban extension to be developed to the north and east of the town, which will provide:
 - 1,000 new homes, with a further 500 if adequate highways mitigation can be demonstrated;
 - 600m² retail floorspace; and
 - 3ha commercial employment space
- 1.13 This strategic allocation will be subject to a masterplan encompassing Garden City principles and will deliver a range of new facilities including a new neighbourhood centre, primary and secondary school provision, indoor and outdoor sports facilities, a care home and a site for Travelling Showpeople.



Strategic site allocation north and east of Ware

1.14 The neighbourhood plan area does not encompass the strategic site, however, the development of that site has been carefully considered in terms of its potential impact on the existing settlement, the local community and facilities.

Community engagement

1.15 Work on the WNP has been guided by the need to engage as widely as possible with the different communities served by Ware. Efforts have been made to reach those people who are often more difficult to involve in formal consultations. This has included a series of exhibitions, presentations, and surveys. These will be more fully set out in the Consultation Statement to be submitted alongside the Submission Version Plan at Regulation 16. A timeline of activity is summarised in Figure 1.2.







Date	Milestone	Key activities
2018	Ware Town Council decides to	Neighbourhood Area is designated
	prepare a Neighbourhood Plan	Steering Group established
2019	Evidence collation	Topic Groups set up
2020		Dedicated website established
		Attendance at Masterplan meetings (for the
		strategic site N&E Ware)
		Initial consultation days held
		Community consultation to determine key issues
		facing Ware
2021	Informal Plan developed	Consultation events on the informal draft Plan
		Pre-Submission Version Plan finalised
	Regulation 14 Plan finalised	SEA/ HRA Screening
2022	Plan finalised and made	Pre-Submission (Regulation 14) consultation
		Plan amended appropriately into Submission
		Version and submitted, with supporting
		documents to EHDC
		Regulation 16 consultation run by EHDC
		Plan independently examined
		Plan finalised for Referendum
		Plan 'made' and forming part of the strategic
		development plan

Figure 1.2: Engagement activity timeline

1.17 Discussions with EHDC have taken place on each of the topic areas covered by the Plan. In addition, communication with local groups and neighbouring parishes has taken place.

Sustainability of the Neighbourhood Plan

- 1.18 The Neighbourhood Plan has been screened to ascertain whether a Strategic Environmental Assessment (SEA) and/or Habitats Regulation Assessment (HRA) is required. The screening document was subject to consultation with Historic England, Natural England and the Environment Agency between [x and x]. The screening Determination Statement has concluded that the Ware Neighbourhood Plan is [unlikely to result in significant environmental effects and therefore does not require an SEA or an HRA].
- 1.19 A copy of the Screening Determination letter and statement is included within the Basic Conditions Statement, which accompanies this Submission Version Neighbourhood Plan.

2 ABOUT WARE

Ware is an ancient historic Hertfordshire market 2.1 town of circa 20,000 people, located close to the county town of Hertford. The Prime Meridian passes to the east of Ware. The River Lea³ runs through the centre of Ware, providing a 'green lung' for walkers and cyclists, and an inland navigational connection with neighbouring Hertford connecting the town with London and the national canal network and neighbouring Hertford. In the early 20th century, there were more than 70 public houses in the town, most of which have become private homes, leaving only 14 operating currently.



The River Lea

2.2 Archaeology has shown that Ware has been occupied since at least the Mesolithic period (which



Ware Priory

ended about 4000 BC). Thus, it has been said that Ware is one of the oldest continuously occupied sites within Europe. During the pre-Roman Iron-Age, the River Lea was a convenient trade route from the Continent. With the river crossing allowing further access, the Iron-Age settlement became an important trading centre. Following the Roman invasion of

AD 43, the area continued to develop and a Roman town grew up either side of the road known as Ermine Street. The river crossing was the centre for the Saxon town. The Norman overlords developed Ware along the river, creating the High Street and the bridge, which superseded the Ermine Street and ford crossing. The Town's modern name probably dates from the 9th century, when weirs were built on the River Lea to prevent Danish Viking long ships escaping after a

battle with Alfred the Great near Ware.

2.3 Ware has numerous locally and nationally listed assets, including four Grade I, fifteen Grade II* and 181 Grade II. The Grade I assets comprise the remains of the 14th century Friary, one of the few friary buildings to have survived the dissolution of the monasteries under Henry VIII. It became known as The Priory and is currently used as the Town Council's offices. Place House Hall is a manor house dating to the 13th/ early 14th century and is one of



Place House

³ The river is known by the terms 'Lea' and 'Lee'. This document refers to it as the River Lea.



Scott's Grotto

the most important early medieval timber-framed structures in the county. Scott's Grotto, built in the 1760's by local poet John Scott, is Grade I listed complex of rooms and tunnels, clad in a variety of shells, fossils and other materials. The tunnels extend over 20 metres into the chalk hillside with the deepest chamber being some 10 metres below the hilltop. Finally, St. Mary's Church is regarded as a fine example of 14th and 15th century architecture and contains many items of historic interest, including its stained-glass

windows and organ.

- Ware was considered the 'premier malting town in England'; with more than 100 malthouses in the early 20th century, sending most of its production to the London breweries via the River Lea.
- 2.5 Ware is probably best known for the 'Great Bed of Ware', which was mentioned by Shakespeare in Twelfth Night and is on display in London's Victoria and Albert Museum. Other literary references to the Bed include plays of Ben Johnson, Thomas Decker, John Webster, Richard Brone, John Wilson and George Farquhar in the 17th century. It also appears in a poem by Lord Byron in the 18th century and in one of Dickens Christmas stories in the 19th century.
- 2.6 The north bank of the river behind the High Street has several 'Gazebo's', originally known as 'Dutch Houses', the oldest of which date to the reign of King William of Orange in the 1690s. They were a peaceful retreat for the owners of the High Street Inns and their guests and restored by the Ware Society in the 1980's.



Ware's gazebo's

2.7 Today, Ware's largest employer is GlaxoSmithKline's (GSK). Their large pharmaceutical research and production sites are located adjacent to the River Lea, to the west of the Town Centre.



GSK

2.8 Ware's educational current provision includes: several preschools and nurseries; eight primary schools; two secondary schools; one school for students with special needs; and Ware of the Hertford College (HRC) - including the college's 'Creative Art & Enterprise,', 'Hair and

- Beauty', 'Business and Computing' and 'Inclusive Learning' Departments..
- 2.9 Ware has good local road traffic links to the M25 / London and Cambridge via the adjacent A10. Easy access to the A1(M) is provided via local A10 junctions, i.e. with the A602 (via Stevenage), and the A414 (via Hertford and Hatfield). Easy access to the M11 and Stansted Airport is provided via the local A10 / A120 junction.
- 2.10 The town has moderately reasonable local public transport provision:
 - Ware Rail station is on the London Liverpool Street Hertford East Branch Line operated by Abellio Greater Anglia, and offers a half hourly rail service to/from London and Hertford.
 - Daytime bus services operate within the town and connect Ware to local villages and nearby towns including Stevenage, Harlow, Waltham Cross, Hertford and Hatfield.

Challenges facing Ware

- 2.11 The WNP seeks to address, as far as is possible, the challenges that face the community. In summary these challenges are:
 - Meeting the demands of an ageing population in terms of ensuring housing, services and facilities are accessible and suited to their needs.
 - Ensuring that new homes are of the type and affordability to enable young people who grew
 up in and around Ware the chance to live locally rather than be forced to move away.
 - Encouraging younger people and families to locate to the town.
 - Managing the integration of the prospective strategic mixed-use development on land allocated immediately to the north and east of the town.
 - Supporting the ongoing viability and vitality of the town centre and encouraging the continued presence of major employers in the town.
 - Supporting employment that exists in the town, including opportunities for those wishing to work from home or more flexibly.
 - Safeguarding the valued green spaces and wider natural setting, including the River Lea, of the town.
 - Conserving the town's historic assets, and encouraging aesthetically pleasing design in new developments, that contributes to and enhances the existing identity and character of the town.
 - Improving accessibility to services within and near the town through the provision of a network of footpaths, cycle paths, and public transport - to support active travel and help to reduce over-reliance on car use.
 - Building on the strong sense of community and active voluntary sector in the town.
 - Encouraging high quality development that contributes to the mitigation of climate change.

3 A VISION FOR WARE

Vision for the Neighbourhood Plan

3.1. In consultation with the community, the vision for Ware to 2033 is:

Ware should be kept as an identifiable attractive town community, which enjoys the peace associated with being part of the countryside, while still contributing to the wider geographical community.

The character of Ware must be maintained, in order that it remains an attractive place in which to live, work and visit.

Neighbourhood Plan Objectives

3.2. The objectives of the Neighbourhood Plan are as follows:

Objective 1: a thriving modern market town, underpinned by its heritage and promoting beauty;

Objective 2: an attractive place to live, where the natural environment is valued and safeguarded;

Objective 3: a place where people can work in rewarding jobs supporting a vibrant economy;

Objective 4: a caring community, supporting residents of all ages and social groups through health, education, employment, and enjoyment of cultural and leisure facilities;

Objective 5: an attractive Town Centre which retains its human scale, and where people want to access services, meet and shop; and

Objective 6: a place that fosters mobility and healthy living, with a sustainable transport network for walkers, cyclists and those who depend on public transport.

4 HOUSING

Policy W1: Meeting the housing needs of Ware's population

Purpose

- 4.1. This policy seeks to ensure that there is a range of general housing that is designed to be capable of meeting the needs of people in Ware as they age and their requirements change.
- 4.2. It is important to note that the WNP does not seek to allocate sites for housing development. Evidence gathered relating to the amount of housing needed shows that this is capable of being met through the strategic allocation of land North and East of Ware. Any additional development would come forward within the settlement boundary and would be treated as windfall. Therefore the focus of the WNP is to ensure that the right sort of housing is developed.

Justification

4.3. A significant proportion of Ware's population is of retirement age. In 2018, over 18% of residents were aged 65+. This is similar to other Hertfordshire towns of an equivalent size, and mirrors a wider national trend – see Figure 4.1.

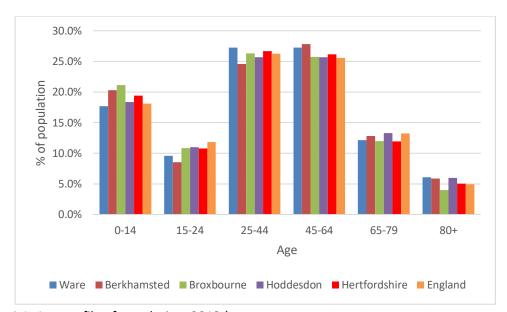


Figure 4.1: Age profile of population, 2018 (Source: Herts Insight, mid-year population estimates)

4.4. Over the period between 2011 and 2018 Ware has seen a significant increase in the proportion of its population aged between 45 and 64, i.e. those who will be at or approaching retirement over the plan period, and between 65 and 79 (see Figure 4.2).

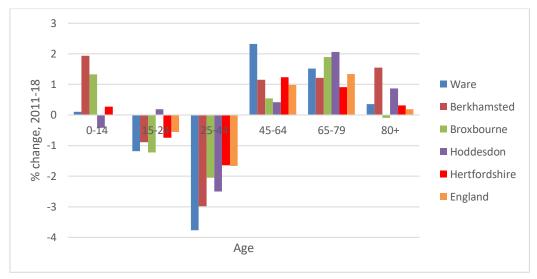


Figure 4.2: Population change, 2011-2018 (Source: Herts Insight, mid-year population estimates)

- 4.5. It is therefore important that a good proportion of the new housing stock in Ware can meet the needs of people as they age. Whilst bungalows are often considered popular among the older age group⁴, to provide flexibility in the housing stock, the issue should not be addressed solely by building bungalows. General housing is capable of being designed with the needs of people in mind as they age. The focus should be on smaller housing (suitable and more manageable for older 'downsizers') that is close to shops and services (principally in Ware town centre).
- 4.6. Policy HOU1 in the East Herts District Plan requires the provision of accessible and adaptable dwellings to meet the changing needs of occupants over their lifetime. Policy HOU7 requires sites of 11 or more dwellings to meet the higher Building Regulations requirements relating to wheelchair use. However, these policies do not say what types of features are important as part of such a development to make them attractive to older people.
- 4.7. The Housing our Ageing Population Panel for Innovation (HAPPI)⁵ has, since 2009, promoted a series of principles for good design of housing. Many are recognisable from good design generally good light, ventilation, room to move around and good storage but they have particular relevance to the spectrum of older persons' housing which needs to offer both an attractive alternative to the family home and be able to adapt over time to meet changing needs. Of the ten key design criteria, the most relevant ones that reflect what the community of Ware has said is needed are:
 - Space and flexibility
 - Balconies and outdoor space
 - Adaptability and 'care ready' design
 - Positive use of circulation space
 - Shared facilities and 'hubs'
 - Storage for belongings and bicycles

⁴ Inside Housing - News - More than half of older people 'would consider living in bungalows'

⁵ HAPPI - Design - Topics - Resources - Housing LIN

4.8. Good design to deliver these criteria is particularly important for smaller dwellings such as flats. Ware has a high proportion of flats (over 31% of all dwellings in the town – source: 2011 Census) and many of the development opportunities in the town in recent years have delivered apartment living. This must ensure that it is aimed at meeting the needs of older people as well as the younger working population.

POLICY W1: HOUSING TO MEET THE NEEDS OF OLDER PEOPLE

Residential development that could reasonably be expected to meet the needs of older people (by virtue of its size and location) should demonstrate how it has reflected the Housing our Ageing Population Panel for Innovation (HAPPI) principles, particularly:

- i. Space and flexibility
- ii. Balconies and outdoor space
- iii. Adaptability and 'care ready' design
- iv. Positive use of circulation space
- v. Shared facilities and 'hubs'
- vi. Storage for belongings and bicycles

Conformity Reference: NP objective: 4; EHDP (2018): HOU1, HOU7; NPPF: 62

4.9. The WNP does recognise that there are other issues relating to housing in Ware, not least its affordability for younger people on average incomes. These are matters which in planning policy terms are addressed at the strategic level, i.e. through the East Herts District Plan. However, it is acknowledged that this has been a long-term problem of considerable significance that needs to be addressed, be it through district or national policy.

5 CHARACTER, HERITAGE AND DESIGN

Policy W2: Reflecting the character of Ware through high quality design Purpose


5.1. This policy seeks to ensure that new development is well-designed and contributes to, and where possible enhances, the distinctive market town character of Ware. The policy and its supporting text add greater detail to the strategic District Plan policies on this topic, by defining meant by 'local character' in the context of Ware.

Justification

5.2. Past generations of people and development have created the features that give Ware its identity today. This process has been gradual, taking place over many centuries, and the streetscapes that exist today have a distinctiveness that derives from variety. They contain heritage assets of all kinds, including characterful buildings, historic landmarks and archaeological features, both exposed and still beneath the ground. Much of Ware is recorded as



Archaeological excavation at Ware
Priory



Conservation Area Appraisal

an Area o Archaeological

Significance and there are over 200 individual and clusters of nationally listed buildings across the town. The town is also home to two Scheduled Monuments: Ware Priory⁶ and a Section of Ermine Street, north of the Hertford Branch Railway.

- 5.3. This built heritage is important because it helps to create a sense of place and belonging for those living in Ware. It is also attractive to visitors to the town and therefore has an economic value in supporting regeneration and the visitor economy. The historic assets that contribute to Ware's character are an irreplaceable resource and should be conserved for future generations to enjoy.
- 5.4. Much of the centre of Ware is designated as a Conservation Area, for which an Appraisal and Management Plan was adopted in

2016⁷. It defines the essential qualities that comprise this historic core, provides guidance for

⁶ The Scheduled Monument is officially recorded as 'Ware Friary', however locally it is referred to as Ware Priory.

⁷ https://cdn-eastherts.onwebcurl.com/s3fspublic/documents/Ware adopted modified Dec 2016 to remove empty gap affecting page numbering _only.pdf

development proposals, measures for enhancing the area, and policies for its preservation. The Conservation Area is sub-divided into four Identity Areas, although these are not mapped in the Area. Work on the WNP has enabled fuller descriptions, which can assist in guiding any future development proposals. The areas are mapped in Figure 5.1.

- 5.5. Identity Area 1: the central historic core, essentially consisting of the High Street south to the River Lea, Church Street, part Baldock Street, south part of Crib Street, West Street, East Street and Kibes Lane.
- 5.6. This area has a particularly large concentration of listed buildings, over 60% of which date from the 16th and 17th centuries and earlier. This is considerably higher than



17th century nurse's cottages for Bluecoat School

- the national figure of buildings of this age, which Historic England advises is 34%. This core of the town, this forms the focus of the original settlement, is recognisable for its narrow streets, burgage plots and yards, many of which would have supported the malting heritage of the town. Original cobbled road surfacing still exists in parts.
- 5.7. The river is significant, having been the focal point of the original settlement. It follows therefore that there is a close relationship between the historic buildings, the River Lea and New River, where waterside structures including the Gazebos contribute greatly to the character of the area.
- 5.8. There are examples of more modern designs that complement the existing streetscape, for instance Christopher Court and Swan Mews.



Christopher Court picks up on build elements (materials, colours, architecture) from the surrounding context

- 5.9. Future development considerations are as follows:
 - Reinforce the relationship between the historic core and the rivers.
 - Development proposals to pick up on elements from surrounding historic buildings materials, colours, architectural features, layouts.
 - Retaining remaining features of the malting industry
 - Retention of original paving or, where necessary, mirroring this using traditional materials (stone) and patterning.
 - Retaining prominent historic architectural features in redevelopments or retrofitting of buildings.
 - Restoration of features to original form.

- Encouraging more sympathetic fascias and shop front design, co-ordinated to complement historic buildings.
- Work with partners (EHDC, Historic England) to identify proposals to restore heritage assets considered to be at risk.
- Retain trees and hedgerows (notably along the riverside and in St Mary's Churchyard) and seek opportunities for additional planting.
- Reducing or repurposing unnecessary street clutter.
- 5.10. Identity Area 2: principally being south of the River Lea consisting of Amwell End, Broadmeads, Station Road and London Road/Hertford Road, including New River and bounded in the east by Viaduct Road.
- 5.11. Much of this area is designated as being of archaeological significance. There are numerous listed buildings here, many originally commercial in nature given the proximity of both the railway line, which crosses east-west, as well as the river.
- 5.12. Viaduct Road was constructed in 1843 for the Turnpike Company by the Eastern Railway as a condition of the latter's Parliamentary Bill because the level crossing in Amwell End would intermittently obstruct the Turnpike Road. The former Goods Shed has been



The former Goods Shed has been redeveloped

- attractively redeveloped as apartments adjacent to the station. This along with the Railway Station buildings and the former Station Hotel opposite are all Grade II listed. In Amwell End, twelve of the properties on the east side are Grade II listed, notably the Neelakash Restaurant at No. 3 (former shop frontage elements conserved), the Drill Hall with its partially tiled frontage, and the Spread Eagle public house.
- 5.13. Along London Road / Hertford Road, The Royal Oak public house and the railings of the New River are listed Grade II and Amwell House (recently restored and redeveloped as apartments) is Grade II*. The riverside gazebos are visible form the towpath along the northern edge of the area. There is an extensive car parking area at Broadmeads and a large open unkempt low-lying field, known as Gilpins Field, at the junction of London Road and Viaduct Road. The latter is considered an important gateway to the Conservation Area and perhaps more generally to the town; as such its openness should be protected. The field is owned by Thames Water and discussions are in place to explore options for creating a nature reserve here. Further detail on this is provided in Policy W12 (Green and blue infrastructure and delivering biodiversity net gain) of this Neighbourhood Plan.





Important open spaces along the River

London Road/Viaduct Road junction: an important gateway to Ware

5.14. This Identity Area is possibly the weakest one from an aesthetics perspective, having seen significant redevelopment. There is a need to ensure that any further development is beautiful, characterful and of a locally-sympathetic design, rather than bland generic architecture that might be found anywhere. here are many features which contribute to the quality of the Conservation Area and many opportunities to initiate further improvements.

5.15. Future development considerations:

- Shop fronts and fascias should complement the historic environment.
- Cast-iron railings contribute to the local character, but some are in a state of disrepair.
- Repair or reinstating of buildings in poor repair and other features, for instance traditional paving materials and designs.
- Mirroring features, materials and colours from historic buildings.
- Improving the 'gateways' to the town and Conservation Area, including the safeguarding of the openness of Gilpins Field.
- Maintain and improve open spaces along the river.
- Retain trees and hedgerows (notably Conifer) and seek opportunities for additional planting.
- Removal of unnecessary street clutter.
- Improving interpretation boards and signage.

5.16. Identity Area 3 principally being Collett Road, Musley Hill, High Oak Road, part of Baldock Street, northern part of Crib Street and New Road.



Former maltings converted to housing

5.17. There is only a scattering of listed buildings within this northern part of the Conservation Area, the most notable of which is the former Ware Union Workhouse off Collett Road.

5.18. A large central part of Identity Area 3 comprises neutral 20th century buildings of limited architectural or historic interest;

these would previously have been the sites of 19th century Malthouses, now lost. Elsewhere, however, there are concentrations of later non-listed buildings of considerable architectural and historic interest dating from the late 19th/ early 20th century. Such concentrations are located along New Road, the south part of Milton Road and Coronation Road areas.

5.19. Future development considerations:

- Repair or reinstating of buildings in poor repair and other features, including original boundary walls and road surfacing.
- Protecting late 19th/early 20th century buildings, some of which may not be listed, from demolition.
- Retaining original features of developments and reflected these in new proposals.
- Recognising the role that chimney pots play in contributing to local character.
- Retaining and improving open spaces, verges and communal seating areas and seeking opportunities to plant additional native street trees.
- Improving the gateways to the town: the roundabout at Watton Road/ Baldock Street is a key entrance point to the historic town.
- Reducing on-street clutter, such as redundant utility cabinets.
- Large area of neutral development around Crib Street in the north of the Conservation Area where opportunities to create an improved environment should be explored.

5.20. Identity Area 4 principally being centred on Priory Street and Buryfield Recreation Ground, parts of Watton Road and Gladstone Road and bounded by the River Lea in the south and including the western edge of Baldock Street.



Trees add character to the riverside

- 5.21. Most of this area is designated as an Area of Archaeological Significance. There is a concentration of nationally listed properties along Baldock Street which principally date from the 16/17th centuries; also former Maltings to the east of Buryfield Recreation Ground and a scattering along Priory Street including the grade I Priory.
- 5.22. There are numerous non-listed properties, most of which are worthy of retention, dating from the 19th and early 20th

centuries. In respect of the latter, the converted Mill buildings along Priory Street are particularly fine. The southern part of Area 4 is dominated by the River Lea and the open area (Lock keepers Island) enclosed by its arms. Open space and gardens around The Priory and Buryfield Recreation Ground play important visual, communal and land use roles.

5.23. Future development considerations:

- Retaining remaining features of the malting industry.
- Retaining and restoring historic street signs.
- Repairing historic railings, for instance alongside the River Lea.
- Improving public seating areas.
- Safeguarding trees and hedgerows.
- Rationalisation of street furniture on small sitting area on Watton Road to west of Gladstone Road.



Example of early street sign

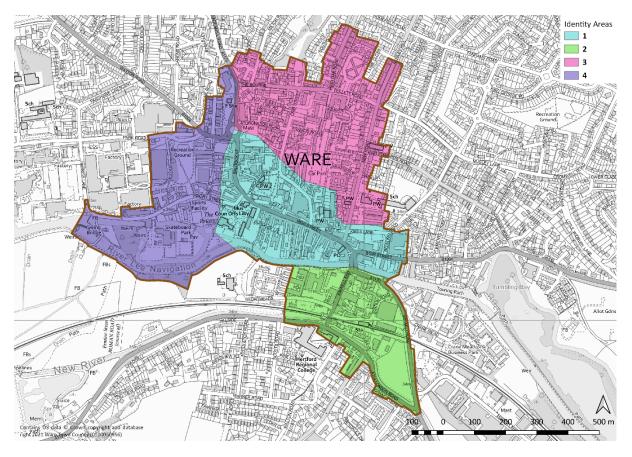


Figure 5.1: Ware Conservation Area: Identity Areas

5.24. The town has continued to develop by way of numerous individual estates from the early 1900s onwards, as shown in Figure 5.2. Whilst not within the Conservation Area, it is considered that in the future, these areas will have become sufficiently embedded to contribute demonstrably the story of Ware and its character. Planning in these areas is less controlled but those submitting proposals for development are strongly encouraged to consider how the proposal will contribute positively to the wider context, bearing in mind layout, height, massing and features typical of the surrounding area. Equally, opportunities to safeguard and add to natural features are encouraged – including trees, wide verges and communal green spaces and seating areas.

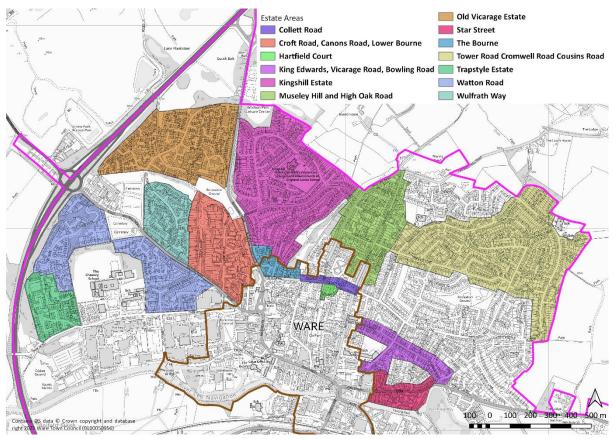


Figure 5.2: Newer estates developed since the 1900s

POLICY W2: REFLECTING THE CHARACTER OF WARE THROUGH HIGH QUALITY DESIGN

- A. Development should, where practical, enhance the local character and vernacular of the town. Proposals should draw on architectural variety found locally, including materials, layouts and colours, with a focus on delivering beautiful design that enhances the quality of the built form. This will help to avoid building design that is inappropriate to the Plan area.
- B. As appropriate to their scale, nature and location, development proposals should demonstrate how they have addressed the following:
 - i. The guidance contained within the Ware Conservation Area Appraisal⁸, conserving those features identified as contributing to the particular Identify Areas;
 - ii. Ensuring that the development contributes to the relationship between the built townscape and the River Lea and New River, for instance retaining and enhancing green space along the river;
 - iii. Retain and, where possible, restore built historical features including: original malting industry features and cowlings, street signs, iron railings, boundary walls and other features, such as windows and chimneys;
 - iv. Retain existing trees and hedgerows and plant new ones to enhance the street scene, in accordance with Policy W12;

⁸ https://cdn-eastherts.onwebcurl.com/s3fs-public/documents/Ware adopted modified Dec 2016 to remove empty gap affecting page numbering only.pdf

- v. Reduce or repurpose unnecessary street clutter, such as unused phone boxes, utility cabinets;
- vi. Ensure that shops fronts and fascias contribute positively to the historic street scene, in accordance with Policy W3;
- vii. Maintain, improve, and create open spaces, green verges and communal seating areas; and
- viii. Make a positive contribution to the visual impact of the main highway approaches into the town, as shown on the Policies Map, which are:
 - a. Gilpins Field, as an open space, at the junction of London Road and Viaduct Road;
 - b. boundary wall and trees at junction of London Road and Grange Gardens;
 - c. roundabout at Watton Road/Baldock Street;
 - d. New Road and Musley Hill; and
 - e. Ware Railway Station

Improvements and enhancements includes, where appropriate, additional native tree planting, the enhancement of roadside green space, the reduction/consolidation of road signs, the retention of historic features including walks and railings, and wider green infrastructure improvements that are identified as being necessary. Contributions from major development in the neighbourhood area will be used to enable this, collected through Section 106 Agreements or the Community Infrastructure Levy mechanism, if and when adopted.

Conformity Reference: NP objective: 1, 2, 5; EHDP (2018): DES2, DES3, DES6, HA1, HA2, HA4, HA5, HA6, HA9; NPPF: 20, 126 to 131

Policy W3: Conserving heritage assets

Purpose

5.25. This policy recognises the important contribution that heritage assets – designated and non-designated – make to the local character and distinctiveness of Ware, both individually and collectively. Where possible, they should be conserved, well-maintained, enhanced and celebrated.

Justification

5.26. The first signs of settlement in Ware can be dated back to 4000BC; consequently, the area is rich in archaeology, and this is recognised by the broad Area of Archaeological Importance that stretches across much of the town. There are two Scheduled Monuments: Ware Priory and a Section of Ermine Street, north of the Hertford Branch Railway. The town has over 200 individual and clusters of nationally listed buildings and structures, including the Grade I listed Church of St. Mary, Place House, The Priory, and Scott's Grotto. Many of these are



Place House

concentrated in the historic core of the Conservation Area, with its layout established in the

12th century, the buildings dating from the 16th and 17th century onwards, and often reminiscent of the commercial activities of the town's history.

5.27. There are many heritage assets, however, that whilst contributing to the historic local context, are not nationally important enough to be included on the statutory List of Buildings of Special



The Church of St. Mary

Architectural or Historic Interest compiled by the Government. These have been identified within the Ware Conservation Appraisal as 'unlisted buildings to be protected from demolition' and are shown in Figure 5.3. Further descriptions of them, including why they are important, are contained in the Ware Conservation Area Appraisal.

5.28. Policy W3 identifies these buildings and structures as non-designated heritage assets, recognising their value to the local character and history of the town.

5.29. In parallel with this policy, it is proposed that these assets are considered by EHDC for inclusion on any Local List for the district. However, the inclusion of any building or structure on such a register is not necessary for the application of this policy.

Local Heritage at Risk

- 5.30. Historic England produces an annual Register of Heritage at Risk. Outside of London it does not include Grade II listings, apart from churches. East Herts District Council produces a Register to cover those Grade II assets, most recently updated in 2018. It includes four within Ware:
 - Marker Stone at Lea Cut on The Meads, New River
 - 17 Japanese Lanterns at Farnhams Hall
 - Westmill Farm House, Westmill Farm, Ware Road
 - Milestone, Baldock Road
- 5.31. Opportunities should be taken to restore these assets where possible.

POLICY W4: CONSERVING HERITAGE ASSETS

- A. The following buildings and structures, are identified as non-designated heritage assets for the purpose of implementing Policy HA2 of the East Herts District Plan:
 - Buildings and structures within Ware contained in the Historic Environment Record⁹;
 and
 - ii. Unlisted buildings to be protected from demolition, as identified in the Ware Conservation Area Appraisal¹⁰.

⁹ https://www.heritagegateway.org.uk/gateway/chr/herdetail.aspx?crit=&ctid=95&id=4762

¹⁰ Ware adopted modified Dec 2016.pdf

- B. Development proposals affecting heritage assets including non-designated heritage assets either directly or indirectly, should enhance the significance and setting of the asset. This could include, where appropriate, the delivery of development that will make a positive contribution to, or better reveal the significance of, the heritage asset, or reflect and enhance local character and distinctiveness with particular regard given to the prevailing styles of design and use of materials in a local area. Proposals are expected to be accompanied by a Heritage Statement.
- C. Development proposals should demonstrate that they have considered the potential impact on above and below ground archaeological deposits to ensure that evidence which could contribute to the understanding of human activity and past environments is not lost. Where a scheme has a potential impact on archaeological remains (below or above ground) a Heritage Statement or similar should be prepared in support of planning applications.
- D. A proactive stance will be taken to any heritage assets that may be at risk. This will include working with property owners to find a use that will enable them to be put back into optimum viable use. Particular care should be taken in the Conservation Area to ensure that alterations and new buildings contribute to the enhancement of the historic environment, in accordance with the guidance set out in the Ware Conservation Area Appraisal.

Conformity Reference: NP objective: 1; EHDP (2018): HA2, HA3; NPPF: 189, 190, 203

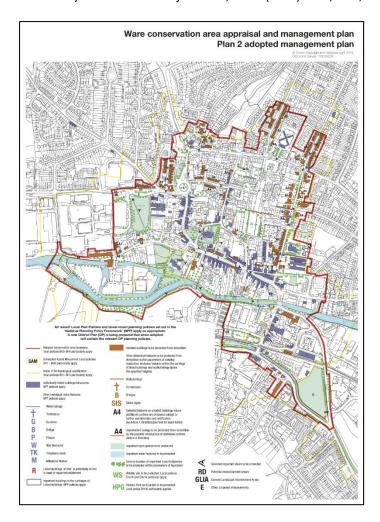


Figure 5.3: Map showing 'unlisted buildings to be protected from demolition' (source: Ware Conservation Area Appraisal)

Policy W4: Design of shopfront signage

Purpose

5.32. This policy seeks to ensure that shop fronts and signage are in keeping with and contribute positively to the character of Ware. This is important given that the main retail and commercial areas of Ware are located within the Conservation Area and individual properties are often listed buildings.

Justification

- 5.33. In addition to the guidance contained in the Ware Conservation Area Appraisal¹¹, the East Herts Retail Frontages: Design & Signage SPD, published in 2019¹², contains comprehensive information about the types of commercial signage that are considered appropriate within the historic towns across the district.
- 5.34. There are also particular nuances in design that are considered to contribute positively to the overall character and individual identity of Ware specifically. The Neighbourhood Plan Steering Group, in partnership with the Ware Society, undertook an audit of the key features of
 - commercial signage in Ware¹³ that are considered to illustrate both good, well-integrated design, in the Ware context, as well as that which should be avoided. If the historic nature and character of the town is to be preserved, the following guidelines should be followed:
 - Signage must consider how it complements, and where possible, enhances the natural historic features of the building;
 - Sign writing on older buildings is considered to contribute positively to the historic look and feel of the town, where it is of a proportionate size and colour;



Example of sympathetic shop front and sign writing

- The use of applied lettering, including plastic lettering, should only be employed in exceptional circumstances; where used, the colours should be muted and appropriate materials used to harmonise with surrounding buildings;
- Where corporate image is important to the retailer then the form of signage should be agreed, and the use of company standard formats must be avoided where these are unsuitable;

¹¹ Ware adopted modified Dec 2016.pdf

https://eastherts.fra1.digitaloceanspaces.com/s3fs-public/2019-10/Retail%20Frontages%20Design%20and%20Signage%20SPD%20v2.pdf

¹³ Contained in the Evidence Base supporting the WNP.

- Blocked signs and electronic signs applied internally to windows must be discouraged because of the overbearing effect on the townscape.
- External decoration, particularly colour choice should be carefully considered in the context of the surrounding work is carried out.
- 5.35. An associated action, detailed in Section 12 of this Plan, will be to work in partnership with EHDC to ensure that signage guidance is adequately enforced.

POLICY W4: DESIGN OF SHOPFRONT SIGNAGE

- A. Proposals for new or replacement shop fronts in Ware should be designed in accordance with Policy DES6 of the East Herts District Plan, and the guidance contained in both the East Herts Retail Frontages: Design & Signage SPD and the Ware Conservation Area Appraisal and Management Plan.
- B. Support will be given in particular to the following design features which are considered to demonstrably retain or enhance character:
 - i. The protection of original architectural detail and, where appropriate, its restoration
 - ii. The use of high quality signage from sustainable materials, such as timber, with the use of plastic or aluminium signage being strongly resisted.
 - iii. The use of sign writing on older buildings
 - iv. Applied lettering should utilise muted colours and be of appropriate high quality materials to harmonise with surrounding buildings;
 - v. Where corporate image is important to the retailer, consideration of how this will contribute to local character rather than detract from it;
 - vi. The avoidance of blocked signs applied internally to windows, which has an overbearing effect on the townscape.
 - vii. Choice of colour that blends well with the surroundings.

Conformity Reference: NP objective: 1, 2, 5; EHDP (2018): HA5, HA6; NPPF: 128, 129, 130

Policy W5: Meeting the highest environmental standards

Purpose

5.36. This policy seeks to ensure that development meets the highest environmental standards in terms of its construction, materials and energy use. This will help to mitigate against climate change.

Justification

5.37. On 12 June 2019 the Government voted to amend the Climate Change Act 2008 by introducing a new target for at least a 100% reduction of greenhouse gas emissions (compared to 1990 levels) in the UK by 2050. This is otherwise known as a net zero target. This is a demanding target, which will require everyone to be engaged, from households and communities to businesses and local and national government. As part of this, the government has set an interim target to cut the country's greenhouse gas emissions 78% by 2035 compared to 1990 levels.

5.38. Being '2050 ready' means that new development will be required to have minimal energy use and net carbon emissions over the year. Unlike Local Plans, Neighbourhood Plans are more limited in what they can dictate in terms of environmental standards, as they must confirm to the minimum requirements as set out by national policy and building regulations. The WNP can however strongly encourage the design and layout of new development to maximise its potential to be as energy efficient as possible and to encourage the use of renewable energy.





Examples of discreet solar panels (source: Historic England)

- 5.39. The efficient use of water is also to be considered. In 2019, Affinity Water, which supplies the area, warned that within the next 25 years and beyond, there may not be enough water in this part of the country due to climate change, population growth and increases in demand. It suggests that local and neighbourhood plans in severely water stressed areas should include targets limiting domestic water consumption. For this reason, the WNP strongly supports Policy DES4 of the District Plan, for achieving total mains water consumption of no more than 110 litres per person per day. This target is equivalent to that proposed as an optional requirement of the Housing Standards Review which corresponds with Code Level 4 in relation to water efficiency.
- 5.40. In summary, there are opportunities to improve and promote sustainability in the neighbourhood area which would help to deliver the government's climate change targets by: following basic passive environmental design including use of efficient and insulative materials; integrating renewable energy systems into new development, including existing and new public buildings; reducing water consumption including through grey water systems; and promoting sustainable forms of transport through priority systems for pedestrians and cyclists.

POLICY W5: MEETING THE HIGHEST ENVIRONMENTAL STANDARDS

- A. Development proposals which incorporate design and environmental performance measures and standards to reduce energy consumption and climate effects will be supported. Proposals which incorporate the following energy design principles as appropriate to their scale and nature will be particularly supported:
 - i. Siting and orientation to optimise passive solar gain.
 - ii. The use of high quality, thermally efficient building materials.
 - iii. Installation of energy efficiency measures e.g. loft and wall insulation and double glazing.
 - iv. Incorporating on-site energy generation from renewable sources such as solar panels, ground, and air source heating.

- v. Reducing water consumption through the use of water re-use measures including rain water harvesting, surface water harvesting and/or grey water recycling systems.
- vi. Providing low carbon sustainable design and avoid or mitigate all regulated emissions using a combination of on-site energy efficiency measures (such as insulation and low energy heating systems), on-site zero carbon technologies (such as solar panels) and, only where necessary, off-site measures to deal with any remaining emissions.
- vii. Providing the infrastructure for adequate electric vehicle charging points for each development, where new parking provision is expected to be made.
- viii. Alterations to existing buildings should be designed with energy reduction in mind and comply with current sustainable design and construction standards.
- B. The retrofitting of historic buildings is encouraged to reduce energy demand and to generate renewable energy where appropriate, providing it safeguards historic characteristics.

Conformity Reference: NP objective: 1, 6; EHDP (2018): DES4; NPPF: 153, 154, 155

6 ECONOMIC DEVELOPMENT AND WARE TOWN CENTRE

Policy W6: Retaining and enhancing the vitality and viability of Ware Town Centre

Purpose

6.1 This policy seeks to help position Ware as a thriving 21st century market town centre by supporting a sustainable mix of uses, which will encourage footfall throughout the day and into the evening.

Justification

6.2 Ware is an attractive and historic market town. As noted previously, the town centre falls fully within the Conservation Area and contains many fine buildings of historic importance, a good number linked to the town's malting heritage. Many of the buildings are nationally listed, with others identified in Policy W3 as non-designated heritage assets, reflecting their local importance. The waterside setting provides an attractive backdrop.



Ware Town Centre

6.3 The East Herts District Plan 2018 categorises Ware as a Minor Town Centre, catering for a mixture of shopping and other service needs, both for its own residents and those of surrounding settlements. The footprint is defined in Figure 6.1 and comprises predominantly high quality, smaller independent stores, as opposed to larger units and is also known for its higher-than-average food and drink offer. There is limited scope for expansion of the existing town centre, hence existing units – both retail and hospitality related - should, where possible, be retained. It is also anticipated that some retail will be provided as part of the urban extension to the north and east of the town. It is vital that such facilities should complement what exists already; it should be of a local nature with enough provision to ensure a sustainable community, without diverting trade from the town centre, where the retail offer will continue to be safeguarded.

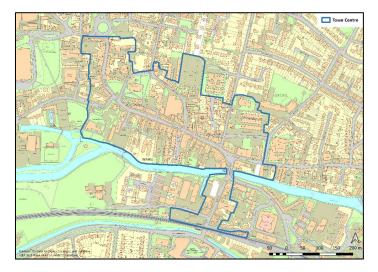


Figure 6.1: Ware town centre footprint

6.4 Like many town centres, over the last few decades Ware has been impacted by a variety of issues including competition from neighbouring towns, out-of-town stores and online shopping. This has been exacerbated by the recent Covid-19 pandemic. Despite this, however, the number of vacant units remains fairly low: just 15 units were recorded as available in March 2021¹⁴.

What are local agents telling us?

Local agents report that independent retail operators comprise approximately 86% of the retail market in Ware. Prior to the Covid-19 pandemic the fastest growing retail sectors were hair dressing salons/barbers, beauty salons, cafés and nail salons, but these have been hit by the lockdown measures. In the short-term, and with social distancing in place, these businesses will likely under-trade for some time. More flexible trading hours could help to tackle this for certain businesses, such as hairdressers who should experience a surge in demand once shops are open fully and without restrictions.

Retail types which are in decline include estate agents, bookmakers, pubs, domestic appliance shops, and travel agents. There has been a tendency for many retail leases to get shorter, and tenants are requesting more frequent break intervals within a lease. It is anticipated the recent changes to the Use Classes Order may encourage many businesses to explore their options, working with landlords to open restrictive user clauses, in existing leases. Many retail chains are on the verge of collapse, and therefore the opening of restrictions on the Use Classes Order will be good news for some.

- 6.5 Whilst the ongoing provision of retail is clearly important, the opportunity exists to host other services and facilities beyond retail to enhance the overall 'product' on offer. This could include identifying cultural and arts uses, providing shared spaces playing host to different activities depending on the time of day, and temporary 'pop'-up' uses, supported by promotional activities to encourage footfall, such as events and markets.
- The conversion of units to residential particularly those on the upper floors could provide a useful source of footfall, while meeting housing needs. It should be noted that permitted development rights are to be extended in August 2021 to enable non-listed Class E (commercial, Business and Service) premises of up to 1,500m² of floorspace and which have been vacant for at least three continuous months, to convert to residential without the need to apply for planning permission. This could have an impact on the retail and commercial offering within Ware Town Centre, although it will not apply to listed buildings. Where it does apply, it will be important that proposals clearly demonstrate, prior to approval, that the impact of the loss of the ground floor Commercial Business and Service use is not detrimental to local character, as required within Conservation Areas.
- 6.7 Housing located within town centre locations should seek to be car-free.

POLICY W6: RETAINING AND ENHANCING THE VITALITY AND VIABILITY OF WARE TOWN CENTRE

Mixed use development proposals for main town centre uses - including employment, office, retail, community, cultural, tourism and residential uses - will normally be supported, subject to other policies in this Neighbourhood Plan. Such proposals should contribute to the following aspirations:

¹⁴ https://waretowncouncil.gov.uk/about/towncentre/available-commercial-properties-in-ware/

- i. They help to maintain a strong and vibrant retail presence within the town centre area, enabling the continued presence of a varied range of small¹⁵ independent shops, in accordance with Policy W8;
- ii. They enhance the provision of leisure activities for both residents and tourists. This could include cultural, arts and community venues, additional overnight accommodation and food or drink establishments;
- iii. They encourage footfall into the evening, where this does not compromise local amenity;
- iv. They provide opportunities for office-based and shared-space employment, which complement and support the town centre's vitality and viability;
- v. They offer opportunities for housing on otherwise, in particular on underused upper floors, where these are shown to be no longer suitable for commercial use; and

The temporary change of use of vacant premises to enable pop-up shops, community advertising displays and activities will be supported.

Conformity Reference: NP objective: 1, 3, 5; EHDP (2018): HA5, HA6; NPPF: 86

Policy W7: A safe, attractive and welcoming public realm

Purpose

This policy seeks to ensure that development contributes to a safe, accessible and attractive public realm within the town centre.

Justification

- 6.9 Maintaining and, where possible, improving the public realm environment will help to sustain Ware's local character and distinctiveness, which in turn will help to maintain its appeal as a destination for residents, businesses and visitors alike. Engagement undertaken for the WNP revealed numerous areas where the public realm could be improved:
- 6.10 Improved linkages between the town centre and residential areas: including to connect to the new urban extension and neighbouring settlements. This would enable greater choice of movement, particularly by foot and cycle, which will help to mitigate against pollution, promote healthier lifestyles and reduce the amount of traffic making and associated congestion. This should be supported by improved wayfinding and signage.
- 6.11 Enhancing the entry points into to the town centre: to enable more attractive entryways for visitors, as set out in Policy W2.
- 6.12 Providing attractive, safe spaces that are accessible to all: There are several small pockets of existing green space, often with seating areas, that should be maintained and, where possible, enhanced. For instance, the Malt Makers Garden and the sitting area in Watton Road.



Example of attractive waysignage

¹⁵ where government's definition of small (<280 sq m)

- The use of native planting, such as street trees and wildflowers¹⁶, would provide shade, an attractive setting and help to screen against noise and pollution.
- 6.13 One notable public space is Tudor Square, centrally located off West Street, which could benefit from improvements to make it a focal point of the town and encourage its use by visitors, businesses and the community. This might include, for instance, a performance area with extra seating to open this area up for family-friendly events and entertainment as well as being a place to stop, sit and relax in the middle of town.



Tudor Square as a focal point for community events and activities

6.14 Encouraging events and activities that celebrate local heritage and bring footfall to the area: The use of events to increase footfall has been considered as an ongoing solution to town centres generally.





Ware Festival and Rock in the Park at The Priory

- 6.15 Proposals that enable and enhance Ware's existing calendar of events should be supported. For instance, the use of temporary lighting or gazebo-type structures at locations including the Priory and in Tudor Square would enable attractive and vibrant environments for public activities. The installation of locally relevant art can also assist in celebrating local history.
- 6.16 <u>Tackling unsightly waste bins:</u> the historic and narrow nature of Ware's streets, combined with the size of the bins, leads to cluttered, blocked pavements and unpleasant street scenes,

¹⁶ The town has an active Ware in Bloom group

regardless of whether it is bin collection day. Often bins are left open. This has several negative consequences on the area:

- Pedestrian mobility is affected as this reduces space for movement. The problem is more
 acute in Identity Area 1 of the Conservation Area, where roads and pavements are very
 narrow. Pedestrians with buggies and seniors are potentially the most impacted by the
 situation. Furthermore, pedestrians have to zigzag between bins because they are not
 grouped properly and some are left in the middle of the pavement.
- The quality of the public realm is reduced, as bins give a dirty and messy impression. This may have a negative impact on the town centre's commercial footfall. Many studies draw a link between quality of the environment and a town centre's economic vitality.





Examples of large bins located to the back of properties, but facing the front of others

6.17 Potential solutions, aside from greater enforcement, include requesting businesses with high waste (for instance food businesses) to prepare a waste management plan alongside any planning applications and screening bins, by building more attractive structures around them. Daily night time collections may also provide a solution, although outside the planning system.



Example of practical and more attractive bin storage

POLICY W7: A SAFE, ATTRACTIVE AND WELCOMING PUBLIC REALM

- A. Development proposals that have the potential to provide public realm improvements should consider and address those opportunities as part of their scheme. In particular, proposals should seek to:
 - Reinforce the distinctive character of the area, as set out in Policy W2 (Character of Development) including through the use of planting, seating, and installation of public art, celebrating the heritage and history of the area.
 - ii. Provide for pedestrian and cycle movement as a priority, including making provision for those with mobility requirements, making appropriate connections to existing footpaths, cycle paths and rights of way, in accordance with the movement routes identified in Policy W15 (Encouraging Sustainable Movement) to improve connectivity and movement within the town.
 - iii. Improve and provide new safe, open public spaces that are accessible, including to those with physical or mental disabilities, and which are suitable for a range of civic, cultural, recreational and leisure activities, including open air markets. Tudor Square and has been identified as an opportunity area.
 - iv. Provide adequate off-street car parking, in accordance with the Vehicle Parking Standards Supplementary Planning Document (2008, or as amended)¹⁷, where required for workers, residents and visitors, which responds appropriately to the local context.
 - v. Contribute to improved wayfinding and signage for the town centre, provided that they can be satisfactorily integrated within their surroundings.
 - vi. Waste facilities that are integrated into the design of buildings and allow for the separate storage and collection of recyclable materials, including compostable material are encouraged. In order to protect visual amenity, such facilities should be suitably screened. Odour should also be mitigated.

Conformity Reference: NP objective: 2, 5; EHDP (2018): DES4, DES5; NPPF: 92, 93, 126

-

¹⁷ https://cdn-eastherts.onwebcurl.com/s3fs-public/documents/Vehicle Parking SPD.pdf

Policy W8: Small business and shared space support

Purpose

6.18 This policy encourages the provision of smaller units¹⁸ to attract independent retailers and other uses. It also supports the idea of shared uses for properties, where this can enable both the ongoing viability of the unit, while providing a range of facilities in line with Policy W6, which supports mixed uses in the town centre.

Justification

- 6.19 There are approximately 290 units within Ware town centre¹⁹, the majority of which are smaller, locally owned, independent businesses. This is perhaps unsurprising given the historic nature of the town. Indeed, The Retail and Town Centres Study, 2013, identified limited opportunities for expansion and little need for larger stores, a situation which has not changed in the interim years.
- 6.20 Despite facing a series of challenges, many of these businesses have continued to flourish and contribute greatly to the character and vitality of the town.



The historic nature of the town lends itself to smaller units

- 6.21 Policy W8 seeks to support the ongoing provision of such units.
- 6.22 In addition, a concern that has emerged over recent years is the closure of key facilities, where some providers nationally are scaling back on physical operations. A particular example of this in Ware is the banking sector; all six of Ware's high street banks (HSBC, NatWest, Lloyds, Santander, Barclays and TSB) have now ceased trading, two as a result of the lockdown during 2020. The Rural Services Network reports that since 1988, more than 14,000 bank branches have closed in the UK, and by 2021, there will only be 5,772 left²⁰. This has obvious repercussions, particularly for older people, who are more likely to have greater mobility issues and extra needs; they are disadvantaged by not being able to perform their banking needs face

¹⁸ where government's definition of small (<280 sq m)

¹⁹ Essex + Herts Digital Innovation Zone data, March 2021

²⁰ https://rsnonline.org.uk/how-covid-19-killed-the-high-street-bank

to face. Equally those on low/lower incomes or without access to private transport are also impacted negatively. The main alternative to physical branches is online/smartphone apps, however the technology cannot provide all the required services, in particular access to money. Whilst money is available from the post office or via cash back (in supermarkets for instance) these only meet some of the demand, and ATMs in particular are being phased out in areas.



Example of a shared banking hub

- 6.23 Solutions sought by other towns across the country affected by this issue include the introduction of shared banking hubs. Such schemes could also address shortages of other important facilities for instance postal services bringing together hubs of like-minded services or shared complementary uses which could, for instance, change depending on the time of day.
- 6.24 The policy therefore also supports the reuse of vacant, including historic, buildings to provide spaces that could offer shared community services and facilities.

POLICY W8: SMALL BUSINESS SUPPORT

- A. Development proposals that foster small, local business activity in the town centre will be supported. Proposals for the significant enlargement units or the merging of multiple units will be resisted within the secondary shop frontage areas of Ware Town Centre.
- B. The reuse of buildings, including historic buildings, within Ware Town Centre for activities that will enhance the vitality and viability of the town will be particularly supported. This could include community uses, retail or business. Any associated physical alterations should be sympathetic to the historic and architectural significance and character of the building concerned.

Conformity Reference: NP objective: 3, 5; EHDP (2018): ED4; NPPF: 86, 92, 93

Policy W9: Supporting commercial premises and land

Purpose

6.25 This policy supports commercial employment opportunities by safeguarding existing designated employment sites and, importantly, identifying additional areas that are considered important commercial and industrial employment sites within Ware.

GlaxoSmithKline plc

Justification

6.26 Ware benefits from a diverse mix of employment land and buildings. Over the years, however, the town has lost much of its employment space –

notably some of the former working maltings – to permitted residential development and this has affected the dynamics of the town. The protection of local employment opportunities will not only provide greater prospects for local people to access jobs but will ensure that these are sustainable in terms of the patterns of commuting that they generate.

- 6.27 Discussions with local commercial agents reveal that there is a shortage in the availability of good quality small unit warehousing, especially units with parking/ loading facilities. Initiatives such as subdividing industrial buildings to provide smaller "easy in, easy out" units offered on flexible terms are very popular. These allow occupiers to expand or retract as necessary. There is also a need to protect existing employment sites from being lost to other uses.
- 6.28 The East Herts District Plan already designates several sites within Ware as Employment Areas. In addition, the WNP engagement process has identified some additional Important Employment Areas and Out of Town centre retail, that are considered to contribute significantly to the commercial offering of the town. These are shown in Figure 6.2.

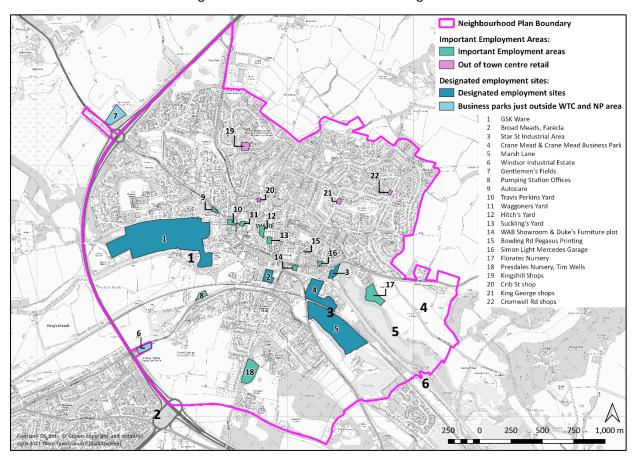


Figure 6.2: Designated Employment Areas and Important Employment Areas in Ware

6.29 Policy W9 seeks to protect existing employment land while also encouraging new businesses.

POLICY W9: SUPPORTING EMPLOYMENT OPPORTUNITIES

A. The Important Employment Areas, as shown on Figure 6.2, are considered to be important employment sites, in addition to those designated in the East Herts District Plan. Applications for B2, B8 and E(g) uses will be supported in these areas subject to the following criteria:

- i. the proposal, including any associated premises, would not have unacceptable harmful impacts on the local environment;
- ii. the proposal would not have unacceptable harmful impacts on the amenity of neighbouring uses, particularly residential through excessive noise and pollution; and
- iii. the proposal would not have unacceptable adverse impacts upon the local road network.
- B. Retail uses in these areas will generally be supported if they have trade links with employment uses or if they are unneighbourly in character (such as tyre and exhaust centres, car showrooms and trade counters). Other uses which do not provide direct, on-going local employment opportunities will not be supported at these sites.

Conformity Reference: NP objective: 4; EHDP (2018): ED1; NPPF: 81

Policy W10: Supporting SMEs, flexible start-ups, and homeworking

Purpose

6.30 This policy recognises the growing contribution of home-based and small-to-medium sized businesses to Ware and seeks to encourage opportunities for them, including by supporting the provision of start-up and move-on business units. This would provide a greater incentive and opportunity for local people to work locally. Homeworking too has become necessary for many in the context of the Covid-19 pandemic.

Justification

- 6.31 A balanced work economy requires a sufficiently large base to ensure the retention of core business support activities, as well as the provision of local amenity and good communications. In this respect Ware, as a traditional market town, has a key role in supporting the rural hinterland. It also has an opportunity to redevelop as a modern market town by providing more space for early-stage businesses and start-ups. This could include incubator space and enhancing the market offer, by an indoor market for example.
- 6.32 Evidence prepared for the neighbourhood plan²¹ explored the potential for new ways of working in Ware. A top objective of the Neighbourhood Plan is to re-inject activity into the Town Centre and increase footfall for the benefit of businesses, both new and old. The changing pattern of retail creates a real and present challenge for all town and city centres, large and small. One way of increasing activity in the town is to create more opportunities for people to work remotely in broadband community hubs.
- 6.33 Homeworking too provides an opportunity: the population of Ware is 18,800 the ONS records that 48% of the UK population are in employment, which equates to 9,024 of the population of Ware in employment. Of those, 15% are self-employed, leaving 7,670 working for an employer. A survey of employers by the Chartered Institute of Personnel and Development shows that 22% are expected to work from home all the time, with another 15% expected to work from home some of the time. These figures are about double the experience pre-Covid and seem to be in line with the very recent KPMG study.

²¹ Insert link to Peter's paper on homeworking opportunities – on the website

6.34 For Ware that translates to 1,687 people expected to work from home all the time, and a further 1,150 expected to work from home some of the time. There is therefore a very substantial potential demand for remote working to be anticipated in Ware. The existing remote working facilities in the business centre hubs identified probably amount to only 150 places available in Ware for remote workers, so there is plenty of opportunity for expansion.

What are local agents saying?

Many tenants are looking to downsize their office spaces and achieve cost savings. At least half of the companies expect a 30% decline in office attendance, whether a result of working from home or redundancies. As a result of this, a scenario is anticipated where there is a 20% - 30% fall in rents for offices. Larger companies are looking to move to their own self-contained space, where they can control their own environment. Flexible leases are therefore high on the agenda, and there is a move away from co-working and serviced offices.

6.35 To provide flexible start-up space, it is necessary to encourage appropriate buildings that can be rented out at sufficiently low rents to attract their use by business start-ups and existing home workers. A potential source of such space is vacant units in the commercial areas or within the Town Centre, which could either be converted on a permanent basis if they are no longer viable for retail use or on a temporary basis.

POLICY W10: SUPPORTING SMES, FLEXIBLE START-UPS AND HOMEWORKING

- A. Proposals to provide work spaces that encourage homeworking and creative small industries, for instance through incubator/start-up business space on flexible terms, will be supported through:
 - i. The provision of new buildings or conversion of existing buildings, including historic buildings within Ware town centre;
 - ii. enabling extensions and appropriately-sized garden offices to facilitate homeworking;
 - iii. enabling microbusinesses; and
 - iv. the provision of start-up businesses by enabling low-cost facilities in cooperative clusters.
- B. As appropriate to their scale, nature and location, proposals for new workspaces should demonstrate the way in which they can be incorporated within their immediate locality without generating any unacceptable impact on the amenity of residential properties and on the capacity and safety of the local highways network.

Conformity Reference: NP objective: 3; EHDP (2018): ED4; NPPF: 81, 83

Policy W11: Ware as a sustainable visitor destination

Purpose

6.36 This policy recognises the important contribution that tourism makes to Ware. It supports the provision of facilities and associated infrastructure that will enable and support a sustainable visitor economy.

Justification

- 6.37 By 2025, VisitBritain estimates that the UK will have a tourism industry worth over £257 billion
 - just under 10% of UK GDP and supporting almost 3.8 million jobs, which is around 11% of the total UK number²².
- 6.38 The tourism industry plays a vital role in the East Herts economy, creating jobs and contributing to the maintenance of facilities. Tourism in East Herts benefits from the high-quality environment of its countryside and historic market towns, along with its road and rail links and proximity to Stansted Airport.



The towpath for walking and cycling

- 6.39 Ware itself, with its rich history and varied heritage, has a lot to offer visitors:
 - The River Lea and the New River provide walking and cycling opportunities, as do the Rivers Ash and Rib. The towpath of the River Lea gives access to nature reserves on both sides of the town the Meads between Ware and Hertford and the Amwell Nature Reserve which attracts birdwatchers nationwide.
 - The town is steeped in industrial heritage, notably the malting industry, having been the largest malting town in England. Unusual historical assets including Scott's Grotto, commissioned by John Scott, the 18th century poet.
 - Leisure facilities include the lido, which is a very popular local attraction dating to the 1930s. Ware sits at the northern end of the Lee Valley Regional Park, which also offers a range of activities, both on water and land.
 - A range of festivals and events, including the Rock in the Priory, the Ware Festival, the Dickensian evening and Heritage Open Days.

²² https://www.visitbritain.org/visitor-economy-facts

6.40 The town is very accessible, less than an hour's drive from London and Cambridge and 30



Narrow boats on the River Lea

minutes from Stanstead Airport. It is also accessible in more sustainable ways: the railway station, with a direct train service to London, is located at the entrance to the town centre, and at the start of the heritage trail. There are regular bus services to nearby towns including Hertford and Harlow. Furthermore, the river itself provides a point of entry to Ware, with a regular waterbus between Ware and Hertford and moorings available to those arriving by canal boat.

- 6.41 There have been few studies into the value of tourism to Ware. The East of England Tourist Board, in 2004, produced the most comprehensive report on tourism in Ware, attributing a value of £24,313k to the visitor economy locally. To put this in context, based on the latest ONS statistics for the UK's GDP, which is £28k/head of population, and a 'notional GDP' for Ware of £526k, tourism in Ware is 4.5% of economic activity based on the 2004 total (the current UK wide figure is 9%).
- 6.42 Given the historic attractiveness of Ware the museum records between 7,000 to 8,000 visitors per year and with its central and accessible location, it is considered that tourism could provide a growth opportunity, in particular attracting the 'visiting friends and relatives' (VFR) market, day trippers and those basing themselves for at least one night in Ware to visit the town and surrounding areas. Making this happen will require local partners to work together to create a Ware brand that can be marketed effectively to the types of audiences that are likely to be attracted to the area. It will also be important that the provision of facilities which cater for the needs of visitors do not detract or harm the very environment that attracts them.
- 6.43 To support this, the following issues and opportunities have been identified:
 - Supporting proposals for additional visitor accommodation – the town has only a limited number of B&Bs in addition to the Premier Inn. If the short-stay market is to be attracted, which offers greater returns for the economy, this would need to be addressed.



Ware Priory

• Providing coach parking bays - coach tourism is a lucrative market, contributing over £7bn a year to the UK economy²³. Ware could capitalise on this, particularly given its proximity to tourism centres such as Cambridge. There are currently no parking spaces for coaches,

²³ Coach Tourism Association, 2020

however, which could be addressed, for instance through dedicated provision or as part of a redevelopment.

- Enabling an evening economy Over the last few years, there has been a considerable amount of development in the town, which has facilitated additional entertainment options. Fletchers Lea and the Southern Maltings now offer a wide range of events, including live theatre, music and film options. New bars, such as The Mixer, offers a "club" type environment with a DJ and a late licence. While pubs like The Punch House and The Bull offer live music at weekends.
- Optimising the tourism value of the River Lea and New River the river provides an attractive backdrop to the town. There is scope, however, for additional river access points, for instance at The Priory, where this can be achieved sensitively.
- Enhancing and adding to the town heritage trail to celebrate the history and heritage of the town this is explored further in the movement section of the Neighbourhood Plan.
- Encouraging nature tourism alongside its attractive river setting, Ware is surrounded by attractive countryside, including some important nature reserves. There is scope to enhance these natural spaces for biodiversity, something explored more fully in section 7 of this Plan, including public access, where this can be achieved sustainably.

POLICY W11: WARE AS A SUSTAINABLE VISITOR DESTINATION

The development and expansion of tourism facilities accommodation, entertainment, visitor attractions and activities connected with day-trippers and staying visitors, and extending the night-time economy, will be supported where the following criteria can be met:

- i. there are demonstrable economic and social benefits of the proposals; and
- ii. the proposal provides links to sustainable forms of transport and is accessible by foot, bicycle and mobility transport; and
- iii. there is no significant detrimental impact (e.g. noise, traffic) on the existing community; and
- iv. dedicated parking provision should be consistent with the adopted Vehicle Parking Standards²⁴; and
- v. the siting, scale and design has strong regard to the local character, historic and natural assets of the surrounding area and the design and materials are in keeping with the local style and reinforce local distinctiveness and provide a strong sense of place.

Conformity Reference: NP objective: 3,4; EHDP (2018): ED5; NPPF: 81, 84, 93

²⁴ https://cdn-eastherts.onwebcurl.com/s3fs-public/documents/Vehicle Parking SPD.pdf

7 ENVIRONMENT AND GREEN SPACE

Policy W12: Green and blue infrastructure and delivering biodiversity net gain

Purpose

7.1 This policy seeks to ensure that the multiple benefits of Ware's green and blue spaces – including their importance in combating pressure on wildlife, habitats, biodiversity and geodiversity and in off-setting the effects of air pollution - are recognised and enhanced. This applies particularly where individual spaces have a greater collective value as part of wider chains of green infrastructure. This will serve to support the requirement to conserve and, where possible, provide a net gain in biodiversity through planning policy whilst accommodating sustainable development.

Justification

- 7.2 The NPPF states that plans should seek to protect and enhance biodiversity and geodiversity including by identifying and mapping habitats and networks. Figure 7.1 maps the green stepping-stones and, importantly, the unbroken green corridors within the area, as well as the water corridors. These are important spaces for the local community for recreational purposes and for visitors to the area, threading through the town itself. They also provide critical spaces as wildlife refuges and routes, such as for bats, to prevent species becoming isolated.
- 7.3 They should be maximised and made properly accessible, where feasible this would help to address the poor provision of accessible natural greenspace that has been identified in the East Herts Green Infrastructure Plan²⁵. Development proposals are encouraged to facilitate improved connectivity between wildlife areas and green spaces that are used by the community.
- 7.4 If significant harm resulting from a development cannot be avoided (for instance by locating to an

this to be the most appropriate mechanism for determining current ecological value and delivering biodiversity net gain. Ecological assessment by suitably qualified people must utilise this metric on all habitats to determine net gain. Ecological reports must be consistent with BS 42020 Biodiversity – code of practise for planning and development.

The Defra biodiversity metric has

been designed to determine and

in terms of habitats, and the

quantify existing biodiversity value,

consequent measures required to

ensure measurable net gain. Net

gain involves a post development

increase in biodiversity units of at

least 10%. Natural England considers

alternative site with less harmful impacts), adequately mitigated, or, as a last resort, compensated for, then planning permission should be refused. Planning permission should also be refused for any development resulting in the loss or deterioration of irreplaceable habitats such as veteran trees and trees of a high conservation value, unless the need for and benefits of the development in that location clearly outweigh the loss. In this instance, substantial compensation as quantified by the Defra biodiversity metric will be considered.

²⁵ Green infrastructure plan joined.pdf (onwebcurl.com) p.10

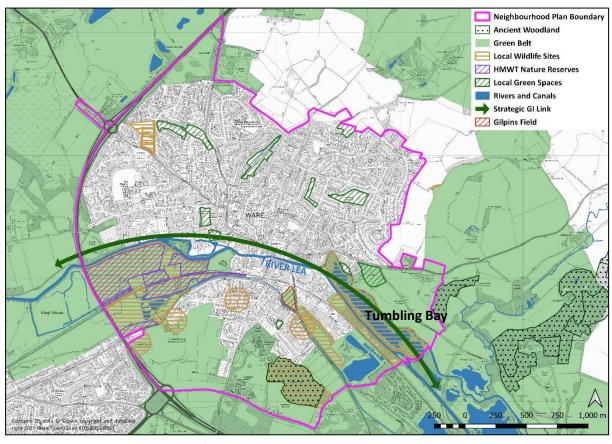


Figure 7.1: The Green and Blue infrastructure within Ware

The River Lea Corridor

The corridor along the River Lea and Lee Navigation provides a strategic east-west route through and beyond Ware. It is an attractive and important backdrop to the historic core of Ware, the town having developed originally around the river's crossing point. The River Lea Navigation has, since medieval times, enabled



River Lea boat moorings near to The Priory

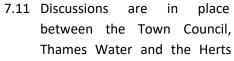
boats to access the river between Hertford, Bishops Stortford and London. As such, it is popular and well-travelled.

- 7.6 From an environmental perspective, the East Herts Green Infrastructure Plan²⁶ identifies the river corridor as a priority for wetland enhancements, including increased greening, to create enhanced 'space for water' and improving biodiversity in the area.
- 7.7 Equally, feedback from the Plan process, supported by the District Plan, recognises the value of the river corridor for recreation, including walking and cycling. Further information about this aspect is set out in Policy W15 (Improving Walking and Cycling).
- 7.8 There has also been a call for new and/or enhanced access points for boats wishing to stop off at Ware, such as at The Priory.
- 7.9 The Neighbourhood Plan supports such initiatives, where it can be achieved sympathetically from a natural and historic landscape perspective and where it maintains the highest water efficiency standard, does not contribute to net loss of water from the waterway and is conducive to the maintenance of the river. Recreational uses should be considered in conjunction with the Canal & River Trust as Navigation Authority to ensure there is no detrimental impact on other recreational users of the waterway or towpath.

Gilpins Field

7.10 Gilpins Field, shown on Figure 7.1 is a triangle of Green Belt situated at the southern end of the town, just south of the railway line. Owned and managed by Thames Water, the space comprises

an unkempt wilderness, providing a habitat to a series of species. It has been identified within the Ware Conservation Area Appraisal as an important natural and green open gateway to the historic are and wider town.





Gilpins Field

and Middlesex Wildlife Trust to explore opportunities to enhance biodiversity on-site by creating a nature reserve to incorporate features, for instance: a pondscape, wet woodland, a community orchard and a tiny forest. This is in line with the District Plan, which supports the creation of orchards, wildflower grasslands and nature reserves, to support biodiversity, and as such, the site is considered to be a biodiversity opportunity area.

²⁶ Green infrastructure plan joined.pdf (onwebcurl.com)

Tumbling Bay

7.12 The Tumbling Bay local wildlife site on the north side of the Lee Navigation at the east side of Ware, is an attractive green space. It is designated as Green Belt land apart from one small corner by the Tumbling Bay weir cottage. The centre is largely taken up by a lake, which was once gravel workings, although these are no longer visible. It is a peaceful and attractive spot, regularly accessed by many townspeople, although



One of the bridges leading to Tumbling Bay

- public access is on a completely unofficial basis.
- 7.13 There are three footbridges connecting to the 'island' Tumbling Bay weir, Crane Mead, and Plaxton Way of which the first is in poor repair but the second has recently been refurbished. All are joined by paths of varying widths, and which are quite muddy in winter. The footpath via Tumbling Way weir bridge is the shortest route to Ware town centre, but this bridge is narrow and the path runs through the Dockyard (Widbury Hill) trading estate.
- 7.14 The lake and surrounding land provide important habitats for flora and fauna; the Herts and Middlesex Wildlife Trust (HMWT) has identified a population of smew duck, for instance, which are fairly uncommon as they are shy and easily disturbed. The existing Green Belt space here, comprising the lake and surrounding strip of land, should be preserved for its important biodiversity value. As with Gilpins Field, there may be potential for biodiversity enhancement, which could attract funding from development sites in the district that cannot demonstrate biodiversity gain on site.
- 7.15 In addition, there is a local aspiration to enable greater public access to the site, where this can be done sustainably. This would help to tackle the shortfall of such access to natural green space in Ware and could include:
 - Regularising public access to the green space so that people can continue to enjoy it
 permanently. Either permissive or public footpaths are highly desirable, at least to connect
 the three footbridges and these paths should be improved to give all-weather surfaces to
 make them accessible;
 - Introducing a cycleway from the Crane Mead bridge to the Plaxton Way bridge, with a full-width all-weather surface. Access to the Crane Mead bridge could be improved by providing ramps at either end in addition to the current steps. The Plaxton Way bridge is already suitable for cycles, although conditions of access through the estate road beyond are not fully clear;

• Providing a direct cycleway leading into Star Street but bypassing the Dockyard trading estate, as the route via Tumbling Way weir bridge and the Dockyard trading estate is clearly unsuitable as a cycleway. Either via a new bridge at the north end of the island or by widening the Tumbling Bay weir bridge and building a new cycle path behind the trading estate by the River Lea (backwater). This would give a much more direct and useful cycling route than currently available.

POLICY W12: GREEN AND BLUE INFRASTRUCTURE AND DELIVERING BIODIVERSITY NET GAIN

- A. Development proposals should be designed to create, conserve, enhance and manage green spaces and connect chains of green and blue infrastructure, as identified on the Policies Maps, with the aim of delivering a measurable net environmental benefit²⁷ for local people and wildlife. Proposals for development must be supported by a biodiversity appraisal, which must demonstrate how negative impacts would be minimised and biodiversity net gain achieved.
- B. The appraisal should demonstrate that where significant harm cannot be avoided, proposed development and other changes should adequately mitigate or, as a last resort, compensate for the harm. The appraisal must demonstrate a measurable biodiversity net gain of 10% by utilising the Defra biodiversity metric (or as amended). Where this is not demonstrated, permission for planning or for change should be refused.
- C. Measures to achieve biodiversity net gain, mitigation or compensation involving the creation of habitat and/or relocation of species, must be agreed by the Local Planning Authority and include sufficient funding to support at least 30 years of post-development habitat management or land use change²⁸.
- D. Proposals that seek to improve the connectivity between wildlife areas and green spaces will be encouraged in order to enhance the green infrastructure of the Neighbourhood area. This includes the expansion of wetlands and woodland. Conversely, proposals which threaten to damage such connectivity will be strongly resisted.
- E. The planting of additional native species trees and/ or continuous hedgerows to provide wildlife corridors and to offset the effects of air pollution and to provide cooling and shelter for people as well as a habitat for wildlife will be supported, in particular alongside the public right of way network.

The River Lea Corridor

- F. Proposals for new/enhanced access points for boats may be supported where appropriate but other types of development that either adjoins or is within the river corridor of the River Lea or its tributaries, as shown on the Policies Map, will only be accepted in exceptional circumstances. Development proposal must:
 - i. incorporate design and landscaping which protects the setting of the watercourses, conserving their heritage value and reflecting the character of the surrounding context. This should be demonstrated through an environmental impact statement, taking into

²⁷ Net gain involves a post development increase in biodiversity units of 10%.

²⁸ This is in accordance with the emerging Environment Bill.

account, for example, geological, ecological, landscape, species, habitats and sustainability criteria and in consultation with the Canal & River Trust, as the Navigation Authority; and

- ii. avoid views onto 'back of development', such as car parks, service areas, bin stores, delivery areas, sub stations and associated car parking, using natural buffering where possible; and
- iii. conserve and enhance the biodiversity, landscape and recreational value of the River, its tributaries and its corridor through the area; and
- iv. include a long-term landscape and ecological management plan for the greening of the river and enhancement/expansion of the wetland environment, in consultation with the Environment Agency; and
- v. enable the retrofitting of SuDS where possible and ensure permeable paving is used.

Gilpins Field

- G. Gilpins Field is an important open space, biodiversity opportunity area and gateway to the historic core of Ware and the town more generally. It should be protected as such and proposals that enable increased biodiversity, better maintenance and the designation of the site as a Local Nature Reserve will be strongly supported.
- H. Forward plans should be consistent with the site's Green Belt status and current peaceful nature.

Tumbling Bay

- I. Development proposals that enhance the site as a wildlife habitat will be supported.
- J. Proposals that enable sustainable community access and use of the site for recreational and educational purposes are supported, where these would not have significant harmful impacts on the amenities of surrounding residents, the local environment or the River Lea Corridor.

Conformity Reference: NP objective: 2; EHDP (2018): NE1, NE2, NE3, NE4; NPPF: 174, 175, 179, 180

Policy W13: Local Green Spaces

- 7.16 Under the NPPF, neighbourhood plans can designate Local Green Spaces which are of particular importance to them. This will afford protection from development other than in very special circumstances. Paragraph 102 of the NPPF says that the Local Green Space designation should only be used where the green space is:
 - in reasonably close proximity to the community it serves;



- local in character and is not an extensive tract of land.
- 7.17 A survey of green spaces in Ware was undertaken. The Steering Group reviewed the green spaces to ascertain whether they might be suitable for designation as a Local Green Space. Many are already adequately protected, for instance where they are already located within the Green Belt or have an existing protective designation attributed to them. The following areas are considered to fulfil the criteria of the NPPF:
 - Lady Margaret Gardens (playground area and open space)
 - 2. The Bourne
 - 3. King George Fields
 - 4. Lower Bourne Gardens
 - 5. The Pastures

- 6. Priory Playgrounds
- 7. Grange Gardens Green
- 8. Buryfields
- 9. Widbury Hill Allotments
- 10. Plaxton Way
- 11. King George Road Allotments
- 7.18 Figure 7.2 shows the location of each of the Local Green Spaces. Detailed maps and descriptions of the spaces, including how they meet the NPPF criteria, are included in Appendix A.

POLICY W12: LOCAL GREEN SPACES

The green spaces listed in paragraph 7.17 and shown in Figure 7.2 and on the Policies Map, are designated as Local Green Spaces.

Local policy for managing development on a Local Green Space should be consistent with policy for Green Belts; proposals for development on Local Green Spaces will not be supported unless they conform to with national policy guidelines.

Conformity Reference: NP objective: 2; EHDP (2018): CFLR2; NPPF: 101, 102, 103, 137, 147 to 151

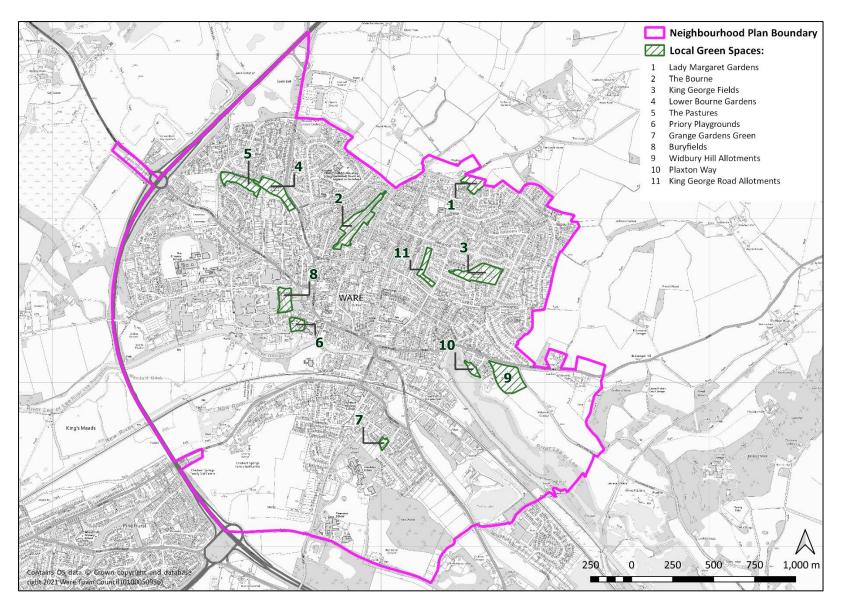


Figure 7.2: Map showing the Local Green Space designations

Policy W14: Managing the environmental impact of development

Purpose

7.19 This policy seeks to ensure that development proposals have considered how they can enhance the natural environment – both flora and fauna – including the features of it that are particularly distinctive to Ware. It also seeks to ensure that development proposals contribute to the provision of adequate open space.

Justification

- 7.20 The NPPF stresses that planning policies and decisions should contribute to and enhance the natural environment including requiring net gain in biodiversity. Protected natural assets in the neighbourhood area, shown in Figure 7.3, include:
 - the Green Belt, surrounding and, in parts, extending into the town; and
 - Ancient woodland at Post Wood an oak-hornbeam Ancient Semi-Natural Woodland which supports a variety of wildlife
 - 11 Local Wildlife Sites
 - Part of the Lee Valley Park
 - Historic Parks and Gardens

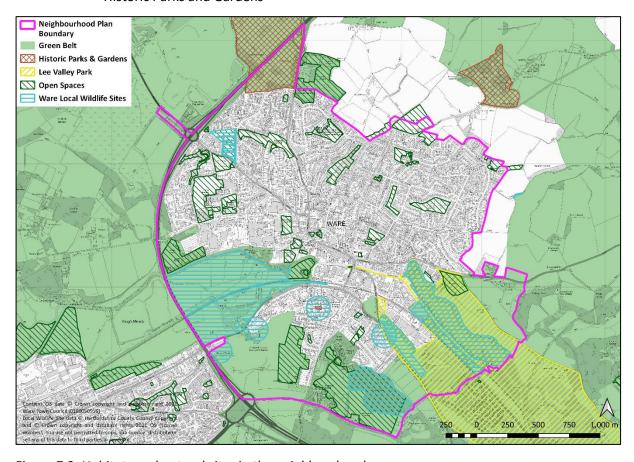


Figure 7.3: Habitats and natural sites in the neighbourhood area

7.21 Other distinctive features particular to Ware that are not protected, yet provide vital habitats for flora and fauna, include veteran and mature trees and established woodland, mature planted gardens, the wide green verges alongside roads and the banks of the rivers. Such features form vital corridors for many animals and birds, especially those migrating, to safely navigate around their domains.



Street trees are an important feature in Ware (Kibes Lane pictured)

7.22 Development proposals are expected to retain, protect, and enhance these habitats where possible and, where appropriate, include a landscape and ecological management plan, with a list of trees and shrubs to be planted to optimise the greenness of the town. New trees should be native to the UK and selected based on the Woodland Trust Urban Air Quality Report (2012), which provides guidance for street trees based on Urban Tree Air Quality Score (UTAQS) to ensure the best effect is achieved for air quality, to optimise their cooling effect and to protect from disease (see Figure 7.4). Colour of foliage will also be considered as this can enhance the overall appearance of the town throughout the year.

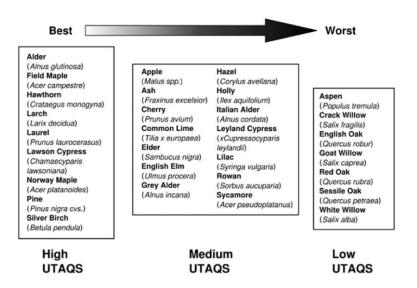


Figure 7.4: Classification of 30 of the most common UK urban tree species using UTAQS

POLICY W14: MANAGING THE ENVIRONMENTAL IMPACT OF DEVELOPMENT

Development proposals should maintain and where practicable enhance the natural environment, landscape features and the rural character and setting of the neighbourhood area.

As appropriate to their scale, nature and location, development proposals should demonstrate that they have addressed the following matters:

Trees and woodlands:

- i. There is no unacceptable loss of, or damage to, existing trees, woodlands during, or as a result of, development. If veteran or notable trees²⁹ must be removed, they should be replaced with trees of a similar potential size and native species elsewhere on the site, unless his is clearly not possible.
- ii. New tree planting will be encouraged. Where new trees are planted or existing trees replace, native or locally appropriate varieties attractive to insects, birds and other wildlife must be used, taking into account Urban Tree Air Quality Score and colour of foliage.
- iii. All priority habitats and mature trees must have a minimum buffer of complimentary habitat of 10m, and more if required (for instance ancient woodland or veteran trees require a minimum buffer of 15m).

Fauna:

- iv. The provision of hedgehog holes in new residential fencing will be supported.
- v. Development proposals which provide bird and bat nesting boxes will be supported.
- vi. The provision of wildlife friendly communal 'green spaces' within new major developments will be supported.

Incorporate open space that is:

- i. in usable parcels of land and not fragmented.
- ii. safe, easily accessible and not severed by any physical barrier.
- iii. is accessible to the general public.
- iv. creates a safe environment considering lighting and layout.
- v. complemented by high quality landscaping schemes.

Conformity Reference: NP objective: 2; EHDP (2018): DES2, DES3, NE3; NPPF: 92, 131, 174, 179, 180

²⁹ As defined by The Woodland Trust: https://www.woodlandtrust.org.uk/media/1836/what-are-ancient-trees.pdf

8 TRANSPORT AND MOVEMENT

Policy W15: Improving walking and cycling

Purpose

8.1 This policy seeks to promote walking and cycling along the routes which are most likely to enable a shift away from the private car for short journeys in and around Ware.

Justification

8.2 Whilst the Neighbourhood Plan cannot prevent people from using their cars, encouraging walking and cycling, particularly for shorter journeys within the town and to nearby settlements - including the urban extension - will be important. Promoting active travel is beneficial in many ways: to promote healthy lifestyles, to encourage social interaction, to reduce traffic congestion, and to help to alleviate air pollution. This latter point is particularly relevant in Ware, which has significant air pollution across much of the town (Figure 8.1).

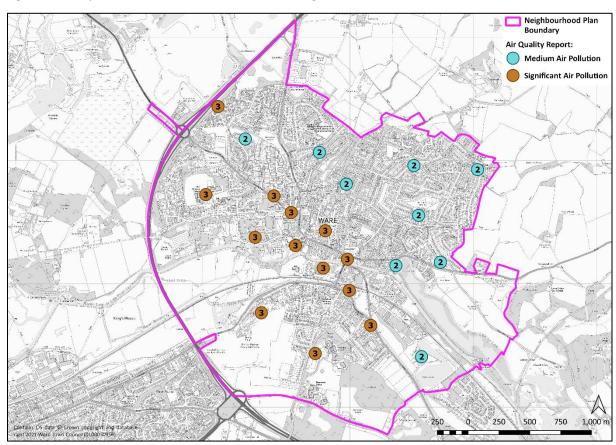


Figure 8.1: Air pollution in Ware (based on the Central Office of Public Interest Air Quality data³⁰)

8.3 Enabling active travel in Ware should be possible as Ware is a highly walkable and cyclable town.

The whole of the town is accessible within 15 minutes by bicycle and Figure 8.2 shows that a

³⁰ addresspollution.org in partnership with Imperial College London

🔳 Neighbourhood Plan Boundary 15 min Walk from Railway Station WARE Chadwell Springs Family Golf Centre 250 Contains 05 data © Crown copyright and database right 2021 Ware Town Council (0100050956)

significant proportion of the community is within a 15-minute walk of the railway station close to the centre of the town.

Figure 8.2: 15-minute walk time from Ware railway station

8.4 There are numerous destinations that Ware residents – including those who will be living in the strategic allocation at north-east Ware – will commonly look to access. These include the town centre, the schools, the main employment areas and the railway station. Improving walking and cycling routes so that they are safe and attractive to users will create the best opportunity to get more people to walk and cycle for their short journeys 'within town'. This will help to reduce congestion on secondary routes.

Walking in and around Ware

- 8.5 The most direct routes to reach the key facilities on foot from residential areas tend to coincide with the main road network. These have pavements and are, on the whole, well-lit and accessible.
- 8.6 To support Policy W11 (Ware as a sustainable visitor destination), the WNP identifies a recreational heritage trail, showcasing the town's heritage, that should be well-maintained for the use of those visiting the town. Shown in Figure 8.3, proposals that enable this route to be well-signposted and fully accessible to users will be supported. The provision of information boards at key destinations along the route will contribute to the celebration and enhancement of Ware's distinctive heritage.

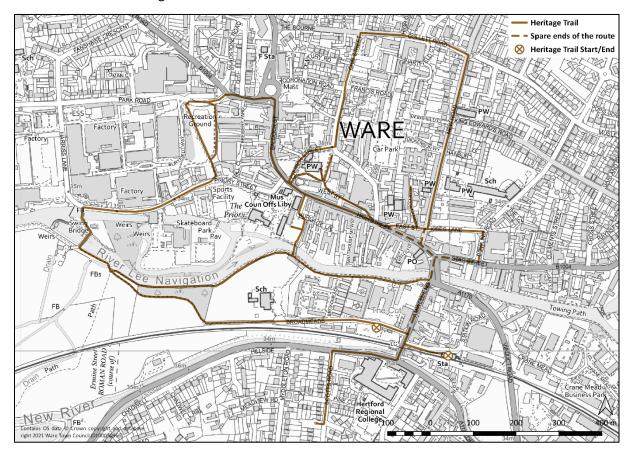


Figure 8.3: Recreational Heritage Trail

Cycling routes in and around Ware

- 8.7 Seven important cycling corridors through Ware have been identified and are shown as CC1-CC7 in Figure 8.4. They are described in more detail in the supporting document 'Cycling routes in Ware'³¹.
- 8.8 Routes CC3 and CC5 along the River Lea are described in Paragraph 8.11 and Route CC4 across Tumbling Bay is covered in Paragraph 7.15.
- 8.9 Routes CC1 and CC1A are essential to achieve the aim of the North and East Ware development to provide safe cycle routes into town and require construction of a short section of new cycleway

³¹ Available from the Neighbourhood Plan website.

- for which three feasible alternative routes have been identified (it should be noted that because Route CC1A is outside the Neighbourhood Area, the requirements of Policy W15 do not apply. Routes CC1 and CC2 also reach areas of North Ware outside the 15-minute walking range.
- 8.10 Likewise, Route CC6 gives routes into West Ware beyond the 15-minute walking range; the key item is upgrading of Poles Lane. Route CC7 is a shorter and safer route from Presdales School to South Hertford (Kingsmead), with the section outside the Neighbourhood Area in Kingsmead parish appearing in the Kingsmead Neighbourhood Plan its plan policies relevant to that section of the route will therefore apply.

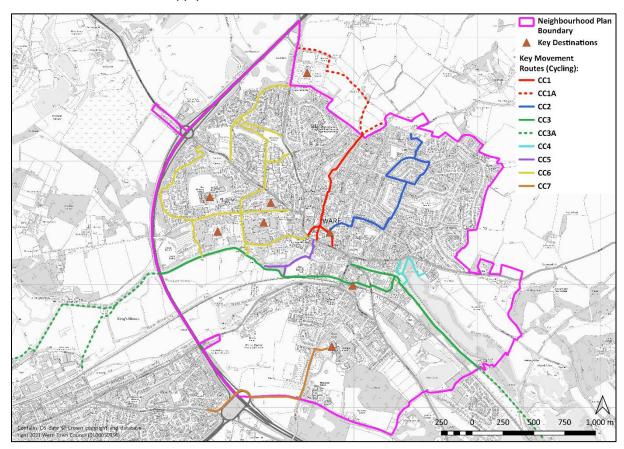


Figure 8.4: Important cycling corridors through Ware (noting that where routes extend outside the NP area these are not directly controlled by Policy W15)

The River Lea corridor for walking and cycling

- 8.11 There is a continuous towpath running along the entire length of the south side of the river, from Hertford through Ware to Stanstead Abbots and down the Lee Valley. There are no actual blockages on this path, but some key improvements are desirable. The north bank of the river is broken up into separate roads and footpaths. Some specific improvements can be made and more circular routes would be possible.
- 8.12 There are bridges across the river at Park Road/Wengeo Lane/GSK, Ware Lock, Burgage Lane, Town Bridge and Tumbling Bay/Crane Mead. All are public rights of way except the last, but only the Town Bridge carries vehicular traffic.
- 8.13 Potential improvements could include:

• Improved surfacing of the towpath: The existing surface of the south side towpath is often poor, and several sections are too narrow for cyclists and pedestrians to pass safely. Drainage is also poor and there is often standing water and mud, even after a light shower. The central section through Ware is tarmacked but narrow and has been distorted by tree roots. The sections outside Ware are stone-based surfaces and cyclists have complained that these are too rough, particularly between Ware Lock and the entrance to the New River west of the town. Sustrans cycle route 61 runs along the towpath for a considerable distance and potentially provides a good Hertford-Ware-Stanstead Abbotts route.

Where cyclists and pedestrians share the towpath, there should be segregation between them wherever possible, and a smooth all-weather surface. Much of the towpath outside central Ware is wide enough to allow separate cycle and foot sections, or could be widened.

- Better mode segregation in the central Ware section: The towpath between the Town Bridge and Burgage Lane is too narrow for cyclists and pedestrians to share comfortably, but it is the most heavily used section by pedestrians both as a key route (between the town centre and the west of Ware and the railway station) and as a leisure and tourist route (to view the riverside gazebos which are Ware's most unique and distinctive feature). The section east of Town Bridge is also narrow. The Sustrans cycle route 61 avoids these sections, going via Broadmeads and Ware Station, and by means of an underpass also avoids a level crossing of the busy A1170. Therefore, the Burgage Lane Town Bridge section of the towpath should be made pedestrian only, with cyclists allowed only if dismounted and giving way to pedestrians.
- New cycle route from Burgage Lane bridge to Broadmeads: If the towpath section above is banned to cyclists, a convenient alternative cycling route is needed from the town centre to Ware station. To achieve this, a link is needed around the west side of Sacred Heart school by upgrading and surfacing a current unofficial footpath (marked in purple on Figure 8.5). The route would be permissive (like Sustrans 61 in this location) and the landowner's permission would need to be sought.

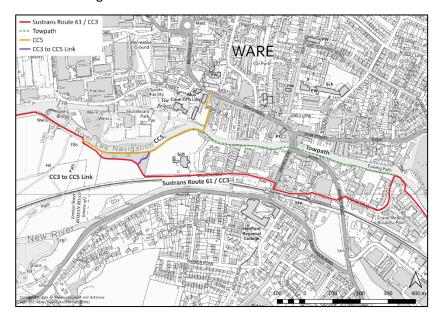


Figure 8.5: Potential new connection between CC3 and CC5

- Better signposting: Both the pedestrian and cycle routes are inadequately signposted at
 present. Where Sustrans 61 leaves the river, this is not clearly indicated and many cyclists
 unwittingly carry on along the narrow towpath. The very useful underpass crossing the A1170
 is not signposted, so clear signage is needed at the Station Road/Stewards Way junction and
 in Crane Mead.
- **Lighting:** The towpath is currently unlit. Discreet ground-level lighting could encourage its safe use by cyclists and pedestrians. The section from Town Bridge to Burgage Lane, and possibly on to Ware Lock with the associated cycleway, are priorities.

POLICY W15: KEY WALKING AND CYCLING ROUTES

- A. Development which provides new transport infrastructure or improves existing transport infrastructure should be designed to maximise use by pedestrians and mobility impaired; and cyclists.
- B. Specific proposals to improve pedestrian and cycle access will be supported. In particular, such proposals should focus on improving access between residential areas of Ware, including new development at North and East Ware, and important local facilities, including schools, the railway station and public transport nodes, community facilities, important employment areas and the town centre.
- C. Improvements to the walking and cycling opportunities along the River Lea corridor surfacing, shared paths, route extension, signposting and lighting as described in Paragraph 8.10, will be supported where this can be achieved without detrimental impact to biodiversity and water quality, in accordance with Policy W12 (Green and blue infrastructure and delivering biodiversity net gain).
- D. To help ensure that residents can walk and cycle safely to local facilities serving the community, new developments must seek to ensure safe access to link up with existing footways and cycle routes, where possible. This is particularly important where existing access is limited but is capable of improvement. Development in locations where no connections with existing footways and cycle routes can be provided is considered to have limited sustainability.
- E. Proposals to enhance the cycle routes identified on Figure 8.4 and the Policies Map are strongly encouraged. Development that is immediately adjacent to these cycle routes will be expected to:
 - a. ensure the retention and where possible the enhancement of the cycle route; and
 - b. be designed so it does not have a detrimental impact on the cycle route and ensure the safety and flow of pedestrians and cyclists.
- F. The provision of dedicated bicycle parking facilities, preferably covered and secure, will be supported.
- G. The Recreational Heritage Trail route (Figure 8.3) should be protected from development that would impede access to pedestrians.

Conformity Reference: NP objective: 5, 6; EHDP (2018): WARE2, TRA1; NPPF: 100, 104, 105, 106

Policy W16: Mitigating vehicular impacts at junctions

Purpose

8.14 This policy seeks to ensure that development proposals fully assess both their potential impact and their cumulative impact on the key junctions in Ware that already experience congestion problems and actively seek ways to mitigate this.

Justification

- 8.15 The strategic allocation north and east of Ware is required to deliver a spine road linking the site with the A10 junction with the A1170. In addition, the East Herts Infrastructure Delivery Plan³² identifies the need for contributions towards improvements at the Rush Green roundabout, specifically an additional lane on the northern slip road approaching the roundabout. These improvements are necessary to mitigate the impact of the 1,000+ new dwellings. If there were to be further growth in this location beyond the plan period, then further mitigation would be required, and it has not been determined whether this is achievable or deliverable.
- 8.16 It is considered that while these mitigation measures may help to accommodate the proposed growth, they will have limited impact on existing problems associated with congestion in Ware. The town has several road junctions and routes that experience regular congestion, particularly at peak periods. This not only delays journeys but increases emissions and associated air pollution. A particular issue is the large volumes of traffic, including heavy goods vehicles, that travel through the town centre.
- 8.17 The following areas were identified through the neighbourhood plan process as being problematic and are shown in Figure 8.6:

8.18 Junctions:

- Star Street roundabout and High Street / New Road junctions these are located very close to each other and handle much of the traffic coming into the town from the south and east;
- Baldock Street roundabout this is heavily used, and congestion can be daunting for cyclists, who have requested a marked cycle lane;
- A10/A1170 Ware North junction the slip roads are too short, causing concern to users.
 It is considered that the junction needs improvement given that it will be the junction for the spine road for the N&E Ware development with the associated construction traffic and large vehicles for Travelling Showpeople; and
- Widbury Hill/Hollycross Road the entry point from the south and east of the town.

8.19 School pickup areas:

- Chauncy School, Park Road; and
- Presdales School, Hoe Lane.

³² East Herts Council (2017) East Herts: Infrastructure Delivery Plan

8.20 Congested roads:

- Ware High Street;
- Star Street;
- New Road and southern part of Musley Hill;
- Park Road and Fanshawe Crescent at school opening/closing times;
- Hoe Lane at school opening/closing times;
- High Oak Road;
- Homefield Road; and
- Collett Road.

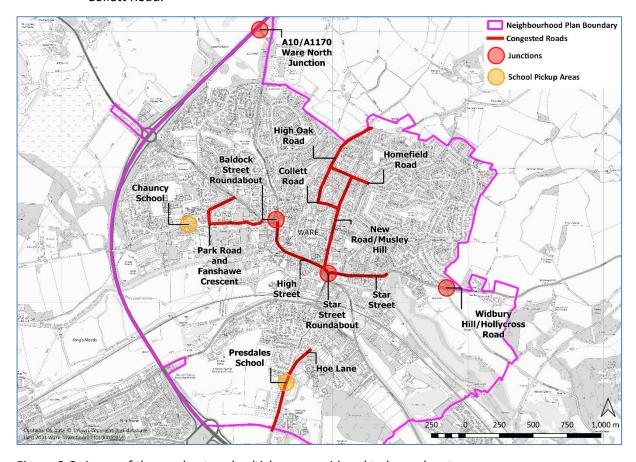


Figure 8.6: Areas of the road network which are considered to be under stress

8.21 The policy adds local detail to Policy TRA2 (Safe and Suitable Highway Access Arrangements and Mitigation) of the East Herts District Plan.

POLICY W16: MITIGATING VEHICULAR IMPACTS AT JUNCTIONS AND PINCHPOINTS

- A. All Transport Assessments (for larger sites³³) or Transport Statements (for smaller sites³⁴) as required by paragraph 113 of the National Planning Policy Framework must address to the satisfaction of the highway authority the direct and cumulative transport impact on road junctions, as listed identified on Figure 8.6 and on the Policies Map:
 - i. Star Street roundabout and High Street / New Road junctions
 - ii. Baldock Street roundabout
 - iii. A10/A1170 Ware North junction
 - iv. Widbury Hill/ Hollycross Road
- B. In particular, such transport impacts must include the impact on the safety of cyclists and pedestrians at the respective local road junction.
- C. Proposals to improve the flow of traffic and pedestrian safety, as well as the environment, on key roads in the Neighbourhood Plan area - Ware High Street; Star Street; New Road and southern part of Musley Hill; Park Road and Fanshawe Crescent; Hoe Lane; High Oak Road; Homefield Road; and Collett Road - will be strongly supported.

Conformity Reference: NP objective: 6; EHDP (2018): TRA1, TRA2; NPPF: 104, 104, 110, 111

Policy W17: Maximising the potential for children to walk safely to school

Purpose

8.22 This policy seeks to ensure that new development in the immediate vicinity of a school protects and, where possible, enhances the safety of pedestrians.

Justification

8.23 One of the key groups whose mobility is commonly compromised by road safety is children. The most well-used routes that approach the schools in Ware area heavily trafficked. If more children are to walk or cycle to school then improvements need to be made, starting with areas closest to the schools. Figure 8.6 shows the areas that have been identified as problematic, notably around Chauncy School (Park Road and Fanshawe Crescent) and Presdales (Hoe Lane, which is extremely narrow).

POLICY W17: MAXIMISING SAFETY OF ROUTES TO SCHOOL

Development proposals on the 'school pick-up/drop-off streets' identified on Figure 8.6 and the Policies Map must demonstrate how pedestrian safety will be maximised and the impacts of queuing cars minimised – for instance demonstrating, where relevant, how the proposal will

³³ For housing: 10 or more homes or the site area of 0.5 hectares or more. For non-residential: additional floorspace of 1,000m² or more, or a site of 1 hectare or more, or as otherwise provided in the Town and Country Planning (Development Management Procedure) (England) Order 2015.

³⁴ Housing: Fewer than 10 homes; non-residential: <1000m² / <1ha or more.

enhance the walking and cycling routes as set out in Policy W12. Proposals to address such impacts will be strongly supported.

Conformity Reference: NP objective: 6; EHDP (2018): TRA2; NPPF: 104, 104, 110, 111

Policy W18: Electric vehicle charging **Purpose**

8.24 This policy seeks to ensure that adequate provision is made for electric vehicle charging, which will assist in effecting a shift toward less polluting vehicles.

Justification

- 8.25 East Herts District Plan Policy TRA3 (Vehicle Parking Provision) requires residential development to make provision for charging points for low and zero carbon vehicles. However, it is important that this is supplemented by charging points at suitable publicly accessible locations around Ware. This will benefit not only residents but also those visiting t he town for leisure and work.
- 8.26 Currently there is only one location in Ware (Asda) that offers publicly accessible charging points³⁵.
- 8.27 Locations within the town centre, at the car parks, key visitor charging point attractions and community facilities are considered good locations for charging points as people can charge their vehicles whilst they are in town. In particular Baldock Street, The Priory grounds, Library Car Park and Tesco Car Park were mentioned as part of the engagement.



Example of a EV

POLICY W18: PUBLICLY AVAILABLE ELECTRIC VEHICLE CHARGING

Proposals to provide publicly available vehicle charging points in Ware will be strongly supported.

Such charging facilities should provide parking spaces with future-proofed four hour or faster electric vehicle charging points (or wireless charging facilities) that are affordable, reliable, and open access.

Conformity Reference: NP objective: 6; EHDP (2018): TRA3; NPPF: 102

8.28 The WNP does not address matters such as parking because these are already addressed by the East Herts District Plan. In particular this requires new development to provide certain levels of off-street car-parking. It is particularly important, if Ware's streets are to be safe for pedestrians and cyclists, that these parking standards are adhered to by new development.

³⁵ Map of charging points for electric car drivers in UK: Zap-Map

9 COMMUNITY FACILITIES

Policy W19: Improving provision of community facilities, including accessible toilet facilities, and promoting shared, flexible spaces

Purpose

9.1 This policy supports the upgrading and expansion of community facilities, in particular where this enables the provision of flexible, shared community spaces. It sets out three criteria with which any such proposals should comply. Furthermore, the policy supports the provision of accessible toilet facilities, which are currently unavailable in central Ware.

Justification

9.2 The town is well served for community, recreational and sporting facilities. It is also fortunate in having over 150 local groups and societies offering a range of activities and facilities to residents of all ages and varied interests. Whilst some of these have dedicated venues, many rely on identifying spaces that are shared with others. The shared use of spaces can be helpful in that it enables different user groups to access facilities at different times of the day, depending on the demands of the groups hiring. This optimises the use of space. Appendix B contains a detail of the venues currently available across the town; whilst there are many, there

are groups still seeking suitable space, for instance the Guides and the boxing club. The latter is currently renting the hall at Leaside but like all clubs / organisations renting they must put all the equipment away and re assembly it. There is a need for more facilities where equipment can be left out and therefore used more often.



Priory Play Area

- 9.3 Equally, there are examples of existing facilities that need an upgrade. The
 - Priory Play Area, situated in seven-acre grounds within Ware Town Centre, provides play equipment for children and an opportunity for relaxation and leisure as part of the visitor experience. It does, however, require updating and has the support of a community group that are fundraising.
- 9.4 Finally, a recurrent problem in the town centre is the lack of available and hospitable toilets for all visitors, with a particular need identified amongst the elderly, disabled, carers and parents with children. Currently several businesses are signed up to the Community Toilet Scheme, whereby facilities are available for use for free. This includes Tesco, Café Frappe and toilets at The Priory, however the remainder are within public houses, which some users may find less inviting than facilities in public areas. A public toilet, preferably a Changing Places³⁶ facility, could address this.

³⁶ Definitions of are provided in Appendix C.

POLICY W19: IMPROVING PROVISION OF COMMUNITY FACILITIES, INCLUDING ACCESSIBLE TOILET FACILITIES, AND PROMOTING SHARED, FLEXIBLE SPACES

- A. Proposals that enable the upgrade, diversification, shared and flexible use of community facilities through extension and upgrading of such buildings and sites for example the upgrading of the Priory Play area will be supported subject to the following criteria:
 - i. the proposal would not have significant harmful impacts on the amenities of surrounding residents and the local environment; and
 - ii. the proposal would not have significant unacceptable impacts upon the local road network; and
 - iii. the proposal would respect the historic importance and integrity of the building as appropriate.
- B. Proposals which deliver publicly accessible toilet facilities within the town centre, where possible a Changing Places facility, as appropriate to their scale, nature and location, will be strongly supported.

Conformity Reference: NP objective: 4; EHDP (2018): TRA3; NPPF: 92, 93

Policy W20: Allotments and community growing spaces

Purpose

9.5 This policy seeks to safeguard existing allotment space and, where possible, encourage new space to be provided.

Justification

- 9.6 Many people wish to grow their own food, which has many benefits, including providing exercise, social contact, reducing food miles and helping to mitigate climate change.
- 9.7 Within the last 20 years the allotment area between Trinity Road, Musley Lane, Musley Hill and Fanhams Road was lost when the Sandeman Gardens development was created. A bit further back, what is now Popis Gardens was also an allotment area. A repeat of this style of development will not be supported.



King George Road allotments (also known as Crosspath Field)

9.8 The two remaining allotments in Ware are managed by Ware Town Council. They have been in their current position for many decades and consequently, the soils are rich in minerals and generations of local people have bonded socially. Their loss would be felt and therefore they should be safeguarded against loss to alternative uses. Equally, proposals to move them elsewhere would also not be supported, recognising the lon-term soil improvement that would

- be needed to match the current investment in the existing environment. As such, both allotments are designated as Local Green Spaces, in the context of their social and wildlife value.
- 9.9 The Cowfields/Fireworks Field allotment site is an important local resource but lies outside the Ware town boundary and therefore just outside the official area of the Neighbourhood Plan. It has, however, been stated in the Masterplanning exercise for the North and East Ware development that it should be retained as green space.
- 9.10 The five-year waiting list (currently closed due to high demand³⁷) for an allotment site demonstrates the demand for additional plots. In a densely developed area such as Ware, however, identifying land for new traditional allotments can be difficult.
- 9.11 An alternative solution is community growing spaces which can be designed into new developments, meaning they are close to residents' homes and involve collective growing by residents that helps to ensure that what is grown is of the right quantity for those residents. They can also help to provide screening from noise and fumes in built up areas, as well as contributing to the street scene.





Examples of community growing spaces

POLICY W20: ALLOTMENTS AND COMMUNITY GROWING SPACES

- A. Proposals that would result in the loss of all or part of the following existing allotment spaces will not be supported:
 - i. Widbury Hill allotments (also known as Warehouse Field)
 - ii. King George Road allotments (also known as Crosspath Field)
- B. The provision of new community growing spaces of a size appropriate to developments and where these can be used to create attractive screening for, for example, car parking areas, roads and commercial servicing areas, will be encouraged, in particular within Ware. Access for vehicles to enable deliveries to the allotment/growing space is essential.

Conformity Reference: NP objective: 2, 4; EHDP (2018): CLFR1, CC1; NPPF: 92, 93

-

³⁷ At July 2021

10 IMPLEMENTATION AND PLAN REVIEW

- 10.1. Ware Town Council is the official qualifying body responsible for the Neighbourhood Plan.
- 10.2. Once the Plan has been 'made', there will be a series of actions that to be undertaken to ensure that the policies within the WNP are being interpreted and used in the way intended. It will also be necessary to maintain a watching brief on changes to the planning policy landscape, both at the national and local planning authority levels, which may have an impact on the Plan's policies. Finally, any non-planning-related projects and activities that were identified will need to be prioritised for delivery, in partnership with other organisations.
- 10.3. Specific actions to be undertaken are as follows:
 - Pursing the projects and activities that are not policy-based, but nevertheless contribute to the delivery of the Plan these are set out in Section 12, divided into priorities towards which developer contributions may be directed and broader, community projects, which have been collated throughout the process, but which sit beyond planning policy. A range of organisations may be involved in delivering these projects and there will be a need for a coordinated approach. Many will require funding and therefore it would be helpful to consult with the community to understand the potential costs and achievability of each. Funding may be sourced from developer contributions or tailored funds, such as the Big Lottery Fund.
 - Commenting on planning applications or consultations relating to the neighbourhood plan area the Town Council has a role in ensuring that the WNP policies are being adequately considered, where relevant, in decisions to determine the outcome of planning applications in the neighbourhood area. A meeting between local councillors, planning committee members and the supporting planning officers at EHDC would be a useful step in ensuring that the purpose and application of the policies is fully understood by all parties. This will assist in ensuring that policies are interpreted and applied in the way intended.
 - Monitoring the application of the Neighbourhood Plan policies to ensure they have been applied consistently and interpreted correctly in response to planning applications there is scope to identify indicators to measure the effect that each policy is having and the extent to which this is delivering against the associated objective. As a minimum, the Town Council would wish to maintain a log of planning applications relating to the neighbourhood area, detailing which Neighbourhood Plan policies have informed the Town Council response and the outcome of the decision. This will assist in understanding whether the policies have been used in the manner intended or whether changes may be required, for instance in any future review of the Neighbourhood Plan.
 - Maintaining a dialogue with East Herts District Council regarding the timing and content of
 any future District Plan it will be important to consider the policies in any emerging
 document and how these may impact the WNP policies. The adoption of a new District Plan
 may trigger a light-touch review of the WNP.
 - Maintaining a dialogue with East Herts District Council and the site promoter of the North and East Ware development.

- Maintaining a watching brief on the national policy landscape changes at the national level
 may impact on the policies contained in the Local Plan and also the Neighbourhood Plan. It
 is therefore important to keep abreast of this, as this could also provide a trigger to
 undertake a light-touch review of the Neighbourhood Plan.
- Maintaining a dialogue with neighbouring authorities on cross-boundary projects.
- Maintaining a dialogue with the local community on the plan implementation ensuring
 that all records of how the plan has been used should be made public. It is also
 recommended that a regular update for instance at the Annual Town Meeting is
 provided, to feed back to the community on progress about both the effectiveness of the
 policies and the pursing of the projects. Such a report might also be embedded into EHDCs
 Authority Monitoring Report, to illustrate how the Neighbourhood Plan is contributing to
 the delivery of strategic policy.
- Considering gaps in the Neighbourhood Plan local issues, concerns or opportunities may arise during the lifespan of the Plan that trigger the need for the inclusion of a new policy. Such issues can be most effectively understood by maintaining open dialogue with the community and other partners.
- 10.4. Whilst it is not a legislative requirement to review a Neighbourhood Plan, it is good practice to do so periodically. This may be because of any of the points noted above. A light-touch review will enable the Town Council to keep the Neighbourhood Plan up to date in general terms, and to ensure that it remains in general conformity with the wider development plan. In this context, it could consider a review of the neighbourhood plan within six months of the adoption of the new Local Plan. Any review should be undertaken in partnership with and ensuring the engagement of the wider community.
- 11.1. The Town Council will consider how best to progress these actions.

11 INFRASTRUCTURE IMPROVEMENTS AND PROVISION

- 11.1 The Town Council is keen to influence the way in which developer contributions are spent in the neighbourhood area to the full extent of their powers under national legislation and planning guidance.
- 11.2 There are different types of contributions arising from section 106 agreements, section 278 agreements and the Community Infrastructure Levy (CIL):
 - A section 106 agreement (based on that section of The 1990 Town & Country Planning
 Act) or planning obligation is a private agreement made between local authorities and
 developers and can be attached to a planning permission to make acceptable
 development which would otherwise be unacceptable in planning terms.
 - A section 278 agreement refers to a section of the Highways Act 1980 that allows developers to enter into a legal agreement with the local authority to make alterations or improvements to a public highway as part of a planning application.
 - The Community Infrastructure Levy (CIL), if adopted by EHDC, would be a non-negotiable charge on development based on a fixed rate per square metre of net additional development on a site, and levied by the District Council. Different charge rates would apply for different types of uses and in different areas. The levy is intended to fund the provision, improvement, replacement or maintenance of infrastructure required to support development in an area as set out in its local plan. With a 'made' (adopted) Neighbourhood Plan, the local community would benefit from an uplift in the level of CIL received, from 15% (capped at £100 per existing property) to an uncapped 25% of CIL receipts from neighbourhood area.
- 11.3 The Town Council intends to regularly review their spending priorities. Any proposed changes to spending principles or priorities will be published for comment by the community and other interested parties. Once finalised, any updated list will be published on the Town Council website and in relevant literature.

12 NON POLICY ACTIONS

1.			
2.			
3.			
4.			
5.			
6.			
7.			
8.			
9.		Daily night time collections may also provide a solution, although outside the planning system.	

13 POLICIES MAPS

This section will include maps showing your policies.

14 GLOSSARY

- **Affordable housing:** Social rented, affordable rented and intermediate housing, provided to eligible households whose needs are not met by the market
- Ancient or veteran tree/tree of arboricultural value: A tree which, because of its age, size and condition, is of exceptional biodiversity, cultural or heritage value. All ancient trees are veteran trees. Not all veteran trees are old enough to be ancient, but are old relative to other trees of the same species. Very few trees of any species reach the ancient life-stage.
- **Archaeological interest:** There will be archaeological interest in a heritage asset if it holds, or potentially holds, evidence of past human activity worthy of expert investigation at some point.
- Change of Use: A change in the way that land or buildings are used (see Use Classes Order). Planning permission is usually necessary to change a "use class".
- Community Infrastructure Levy (CIL): a fixed, non-negotiable contribution that must be made by new development. It is chargeable on each net additional square metre of development built and would be set, once adopted, by EHDC.
- **Conservation area**: an area of notable environmental or historical interest or importance which is protected by law against undesirable changes.
- **Designated heritage asset:** A World Heritage Site, Scheduled Monument, Listed Building, Protected Wreck Site, Registered Park and Garden, Registered Battlefield or Conservation Area designated under the relevant legislation
- **Disability:** There is no single definition for 'disability'. Under the Equality Act 2010, a person is defined as disabled if they have a physical or mental impairment that has a 'substantial' and 'long-term' negative effect on their ability to do normal daily activities.
- **Green infrastructure:** A network of multi-functional green space, urban and rural, which is capable of delivering a wide range of environmental and quality of life benefits for local communities.
- Heritage asset: A building, monument, site, place, area or landscape identified as having a degree
 of significance meriting consideration in planning decisions, because of its heritage interest. It
 includes designated heritage assets and assets identified by the local planning authority (including
 local listing).
- **Hertfordshire County Council:** The county-wide authority has responsibility for strategic matters including waste and minerals planning, public rights of way/roads, education, and libraries.
- **Local housing need:** The number of homes identified as being needed through the application of the standard method set out in national planning guidance.
- Local Plan Local Plans set out a vision and a framework for the future development of the area, addressing needs and opportunities in relation to housing, the economy, community facilities and infrastructure as well as a basis for safeguarding the environment, adapting to climate change and securing good design for the area they cover. They are a critical tool in guiding decisions about individual development proposals, as Local Plans (together with any Neighbourhood Development Plans that have been made) are the starting-point for considering whether applications can be approved. It is important for all areas to put an up to date Local Plan in place to positively guide development decisions.
- Major Development: For housing, development where 10 or more homes will be provided, or the site has an area of 0.5 hectares or more. For non-residential development it means additional

- floorspace of 1,000m² or more, or a site of 1 hectare or more, or as otherwise provided in the Town and Country Planning (Development Management Procedure) (England) Order 2015.
- National Planning Policy Framework (NPPF): the national planning policy document which sets out the Government's planning policies for England and how these are expected to be applied.
- Nature Recovery Network: An expanding, increasingly connected, network of wildlife-rich
 habitats supporting species recovery, alongside wider benefits such as carbon capture, water
 quality improvements, natural flood risk management and recreation. It includes the existing
 network of protected sites and other wildlife rich habitats as well as and landscape or catchment
 scale recovery areas where there is coordinated action for species and habitats.
- **Non-strategic policies:** Policies contained in a neighbourhood plan, or those policies in a local plan that are not strategic policies.
- Older people: People over or approaching retirement age, including the active, newly-retired through to the very frail elderly; and whose housing needs can encompass accessible, adaptable general needs housing through to the full range of retirement and specialised housing for those with support or care needs.
- Permitted development: Permitted development rights are an automatic grant of planning permission which allow certain building works and changes of use to be carried out without having to make a planning application. Most houses have permitted development rights, but flats and maisonettes do not, so planning permission is required. A further example is the conversion of offices, for instance to flats, without the need for planning permission.
- **Pop-up shop:** A pop-up shop is a short-term, temporary retail space where brands—usually ones without a physical presence—can interact in person with current customers and communicate their message to potential new ones.
- **Previously developed land/ brownfield land:** Land which is or was occupied by a permanent structure, including the curtilage of the developed land (although it should not be assumed that the whole of the curtilage should be developed) and any associated fixed surface infrastructure.
- **Retail Frontage**: A street frontage containing retail shops and services. Primary Retail Frontage is found in the town/village centre and includes a high proportion of retail uses. Secondary Retail Frontage contains a greater diversity of uses and may be found outside of the town centre.
- Section 106 agreement: A mechanism under Section 106 of the Town and Country Planning Act 1990 which makes a development proposal acceptable in planning terms that would not otherwise be acceptable.
- Settlement Boundaries: These identify the areas of primarily built form, rather than countryside.
- Supplementary Planning Documents (SPD): Supplementary Planning Documents may cover a range of issues, both topic and site specific, which may expand policy or provide further detail to policies contained in a Development Plan Document, where they can help applicants make successful applications or aid infrastructure delivery.
- **Use Classes Order**: The Town and Country Planning (Use Classes) Order 1987 (As amended in 1995, 2005 and 2013) puts uses of land and buildings into various categories. Planning permission is not needed for changes of use within the same use class.

15 LIST OF EVIDENCE DOCUMENTS

All links correct at [insert date]. Evidence documents are also available on the Ware Town Council website: [insert website]

APPENDIX A LOCAL GREEN SPACES

Details of how the 11 spaces designated as Local Green Space meet the criteria is provided below.

1. Lady Margaret Gardens (playground area and open space)

This green space is located to the north-east of Ware, bounded by Fanhams Hall Road, Lady Margaret Gardens, Brocket Meadows and the hedgerows on to open fields that may become part of Ware N&E development. It contains a small coppice, open grass, newly planted trees and junior& senior playgrounds.





The space is owned and managed by Hertford County Council. Management-wise, some of the area is badly drained. The north-west exit needs a short stretch of pavement by the Fanhams Hall Road.

There are no site allocations or planning permissions pending on the site.

National Planning Policy Framework: Local Green Space criteria	
Close to the community	The space is located adjacent to housing and will also be located near to the Ware N&E development, providing a green space for those future residents.
Demonstrably special to the local community	Recreation: This area provides an informal recreational space for dog-walkers, children, and young people. It houses a children's playground as well as playing field space. Wildlife: It also represents a green buffer/wildlife corridor between the existing housing development and future Ware N&E development.
Local in Character/not extensive tract of land	The space is not considered to be an extensive tract of land.

2. The Bourne

The Bourne is a linear park following the path of the Bourne (stream) from Kingsway to Orchard Close. The boundary is Kingsway, High Oak Road, Southall Close, Bourne Close, Orchard Close, Milton Road, Clarks Close.







It is owned and managed by East Hert District Council. TBC.

The Bourne could provide a good off-road route for cyclists, however, none of the entrances are good for cycles or very accessible. Several possible routes to enhance this would run though private grounds or private roads. The paths have been enhanced recently but can still be muddy in winter.

There are no site allocations or planning permissions pending on the site.

National Planning Policy Framework: Local Green Space criteria	
The space is surrounded by housing and as such is very accessible and	
well-used. There are entrances at Kingsway, steps at Southall Close,	
, , ,	
Clifton Way and a narrow footpath off Milton Road.	
Recreation: There is a children's playgound, a jungle gym, and an	
informal football pitch – popular with children and teenagers. The	
park is used extensively for walking (including dog-walking), and	
other informal recreation.	

	Widlife : The whole area is an important wildlife sanctuary in the middle of town, which is otherwise urban in nature. There are numerous mature trees on site.
Local in Character/not extensive tract of land	The space is not considered to be an extensive tract of land.

3. King George V Playing Fields (King George Fields)

This is a recreation ground located in the heart of Ware. It is one of the largest public open green spaces within the Town and lies between King George Road, Queens Road, Cromwell Road and Hampden Hill. There is a large field for informal recreation as well as playgrounds and equipment including swings, a balance beam, trampoline and stepping boulders.

The field is listed as a Field in Trust, for its historic significance as a "King George Field", a public open space dedicated to the memory of King George V.





The site is owned and managed by East Hert District Council. Management-wise, the N, W and S entrances have large kissing gates which are not ideal for cyclists or accessibility. The NE entrance is unpaved, narrow and can be muddy.

There are no site allocations or planning permissions pending on the site.

There are no site anotations of planning permissions permissions permissions.	
National Planning Policy Framework: Local Green Space criteria	
Close to the community	It sits very close to the King George housing estate, surrounded by housing and as such is very accessible and well-used. There are four entrances: N, NE, S and W.
Demonstrably special to the local community	Recreation: As well as the wide-open recreational space, the site contains two playgrounds and exercise equipment. Historic: This is a King George V field.
Local in Character/not extensive tract of land	The space (2.27 ha) is not considered to be an extensive tract of land.

4. Lower Bourne Gardens

Lower Bourne Gardens park sits between the A1170, Lower Bourne Gardens, Poles Lane and the end of The Pastures. The Pastures park (designated as LGS5) is connected from the Lower Bourne Gardens via a stairway and runs through to Wulfrath Way. The northern edge is also bounded by The Pastures and a footpath and the Bourne.

Lower Bourne Gardens park has a children's playground, cycle path from Kingsway, informal football field and scout huts. The hedge at the northern edge is an important nature highway along Poles Lane. It sits close to the Bourne Gardens and Ridgeway Estates.





The site is owned and managed by East Hert District Council.

There are no site allocations or planning permissions pending on the site.

National Planning Policy Framework: Local Green Space criteria	
Close to the community	The space is surrounded by housing and as such is very accessible and well-used.
Demonstrably special to the local community	Recreation: The park is used extensively for dog-walking, recreation including outdoor gyms and fitness and the children's playground. It is
	used by organised groups, for instance the scouts, for recreational activities.
	Wildlife: The hedge at the northern edge is an important nature highway along Poles Lane. It sits close to the Bourne Gardens and Ridgeway Estates.
Local in Character/not extensive tract of land	The space is not considered to be an extensive tract of land.
extensive tract or land	

5. The Pastures

The Pastures park is an open grassed area with an important nature highway along its northern edge. There are no specific 'built' facilities, but it is widely used for general informal recreation, such as ball-games, walking and picnics.





The site is owned and managed by East Hert District Council. The footpath along The Bourne can get overgrown and needs yearly maintenance. The surface is rough and muddy. The steep banked corner of the open space at Quincey Rd could be enhanced with some steps.

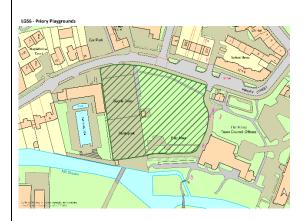
There are no site allocations or planning permissions pending on the site.

National Planning Policy Framework: Local Green Space criteria	
Close to the community	The space is surrounded by housing and as such is very accessible and well-used.
Demonstrably special to the local community	Recreation: The space is well-used by the local community for a variety of informal recreation activities. Wildlife: The Pastures park is an open grassed area with an important nature highway along its northern edge.
Local in Character/not extensive tract of land	The space is not considered to be an extensive tract of land.

6. Priory Playgrounds

Priory Playground park is located centrally between The Priory and the Lido.

It houses a children's playground, a skateboard area, courts, and outdoor gym equipment. Being in the centre of town and close to Asda and a play-centre, they get extensive recreational use.





The site is owned and managed by Ware Town Council.

There are no site allocations or planning permissions pending on the site.

National Planning Policy Framework: Local Green Space criteria	
Close to the community	The space is located in the centre of Ware, close to housing and local
	facilities. As such it is very accessible and well-used.
Demonstrably special to	Recreation: The entire site is very well-used by a range of age groups
the local community	for both informal recreation and using the facilities on offer.
Local in Character/not	The space is not considered to be an extensive tract of land.
extensive tract of land	

7. Grange Gardens Green

Grange Gardens is the only children's playground in the southern part of Ware. It lies between grange Gardens and Presdales Drive. It sits in the middle of the Gilpin Estate.





The site is owned and managed by Ware Town Council.

There are no site allocations or planning permissions pending on the site.

National Planning Policy Framework: Local Green Space criteria	
Close to the community	The space is located within the Gilpin Estate and is well-used by the community here.
Demonstrably special to the local community	Recreation: The playground is popular among local children.
Local in Character/not extensive tract of land	The space is not considered to be an extensive tract of land.

8. Buryfields

Buryfields Green is located next to the Glaxo works and between Park Road and Priory Street. It is an area of open space laid to grass with trees and planting. There is an outdoor playground here for children.





The site is owned and managed by East Herts District Council.

There are no site allocations or planning permissions pending on the site.

National Planning Policy Framework: Local Green Space criteria	
Close to the community	The space is located in the centre of town and well-sed by a cross-section of the community.
Demonstrably special to the local community	Recreation: The playground is popular among local children. The open space surrounding it provides an important resource for a variety of informal recreational activity.
Local in Character/not extensive tract of land	The space is not considered to be an extensive tract of land.

9. Widbury Hill Allotments (also known as Warehouse Field)

The allotments have been in this location for many decades and are extremely well-used, to the extent that there is a five year waiting list for sites.







The site is owned and managed by East Herts District Council.

There are no site allocations or planning permissions pending on the site.

National Planning Policy Framework: Local Green Space criteria

Close to the community	There are two main entry points to the allotments, which are located within an otherwise urban area. A car parking area is located to the north-east of the site, at the Widbury Hill/Hollycross Road junction. There is an unpaved lane to the south-west from Widbury Hill and Plaxton Way.
Demonstrably special to the local community	Recreation: The allotment has been in this location for many decades and is a well-used area for local people wishing to grow their own food. As such, it has social and health (including mental health) benefits. Wildlife: Its rich soils have been developed over this time and the range of planting also attracts a variety of wildlife. This is considered important as an oasis within the built-up town.

Local in Character/not	The space is not considered to be an extensive tract of land.
extensive tract of land	

10. Plaxton Way

The area between Plaxton Way and the Old River Lea is a community space provided as part of the planning permission requirements for the Plaxton Way development. It includes a path to a new footbridge provided via Sec 106. The footbridge is an important link to the Tumbling Way nature area.

There are two Sustainable Urban Drainage areas with shallow depressions to provide some water management and flood relief.





The site is owned and managed by [insert]. Management-wise, the area could be enhanced with some park furniture. The path is accessible and wheelchair friendly on the lake side but the link to the road and pavements is a little awkward.

There are no site allocations or planning permissions pending on the site.

National Planning Policy Framework: Local Green Space criteria		
Close to the community	The space was provided when the neighbouring housing was built. As well as this housing estate, the space is also located next to the Riverside Place care home.	
Demonstrably special to the local community	Recreation: The space is used for informal recreation by local residents. It was provided for this very purpose when the housing was built and therefore it is considered that it should remain an open space.	
Local in Character/not extensive tract of land	The space is not considered to be an extensive tract of land.	

11. King George Road Allotments (also know as Crosspath Field)

The allotments have been in this location for many decades and are extremely well-used, to the extent that there is a five year waiting list for sites.

LGS11 - King George Road Allotments



The site is owned and managed by Ware Town Council.

There are no site allocations or planning permissions pending on the site.

National Planning Policy Framework: Local Green Space criteria				
	The state of the s			
Close to the community	The site is surrounded by housing in a built-up part of the town. This			
	area has two points of access: a driveway off King George Road			
	opposite Popis gardens; and a gate at the end of the north-west cul-			
	de-sac off King George Road.			
Demonstrably special to	Recreation: The allotment has been in this location for many decades			
the local community	and is a well-used area for local people wishing to grow their own			
	food. As such, it has social and health (including mental health)			
	benefits.			
	Wildlife: Its rich soils have been developed over this time and the			
	range of planting also attracts a variety of wildlife. This is considered			
	important as an oasis within the built-up town.			
Local in Character/not	The space is not considered to be an extensive tract of land.			
extensive tract of land				

How the spaces were determined:

In order to determine the spaces to designate as Local Green Space, an initial list of green spaces was taken from the EHDC District Plan Open Spaces (2018) policy map. There are approximately 50 of these open spaces within Ware.

The spaces were categorised into different types, in order to assess them further:

Green Belt: Green Belt defined in the 2018 District Plan is secure for the life of the plan. The following sites are within Green Belt:

1. Wodson Park complex (just beyond neighbourhood plan boundary)

- 2. Wood between A10, Greyfriars and Richmond Close
- 3. Glaxo Playing Fields
- 4. Sacred Heart Primary School spaces
- 5. Widbury Allotments
- 6. Football Field W of Beech Cl, SW of Little Acres, S of Fairway
- 7. Presdales School spaces
- 8. Post Wood
- 9. Post Wood playing fields
- 10. Gilpin Field, Viaduct Road Triangle
- 11. Post Wood Fields. Between Post Wood and A1170
- 12. New River Fields. Between A1170, New River and Marsh Lane.
- 13. Kings Meads East. Between Sacred Heart School, Ware Lock and railway footpath crossing
- 14. Kings Meads West. Between A10 Viaduct and railway footpath crossing.
- 15. Nun's Triangle, Old Hanbury Manor parkland opp Wodson.
- 16. Beyond Crane Mead between Lee Navigation and railway, opp Tumbling Bay
- 17. Tumbling Bay between Lee Navigation and Old River Lea
- 18. Fields between Old River Lea and Hollycross Rd, beyond allotments
- 19. Fields between Widbury Hill Farm and Hollycross Road
- 20. Trapstyle Woods, beween Trapstyle Road and the A10

Whilst Widbury Allotments (5) are located within Green Belt, they are considered to be particularly valued for both their recreational and biodiversity value. Therefore, these have been designated as a local green space.

Schools: In the last 5 years, Chauncy has converted unused playing ground into a housing development. In the last 30 years, Tower School was completely replaced with a care home and a housing development. It cannot therefore be assumed that school grounds are protected from development or, if developed, that they would be retained as open space. That said, caution should also be taken when considering applying additional designations that could, for instance, restrict or hinder an extension or reconfiguration of the school.

Priors Wood school is scheduled for expansion as part of Ware N&E. It is quite possible that the new primary and secondary schools on Ware NE might absorb one or more of the existing schools.

- 1. St Marys Junior School
- 2. Priors Wood School. Due for expansion as part of Ware NE
- 3. Larkspur Primary Academy
- 4. Fives Court Nursery. The Sandeman development put this at risk. It survived and was refurbished, but if it doesn't look viable it could easily be lost again.
- 5. Chauncy School
- 6. St Catherine's School
- 7. Christ Church School

Religious or Memorial: These are not considered to require additional protection:

- 1. Ware Cemetary North
- 2. Ware Cemetary South

- 3. War Memorial Park
- 4. St Mary Churchyard
- 5. Quaker Graveyard, Kibes Lane
- 6. Christ Church Buildings

Low Risk of Development: These sites are mostly small patches of ground that are unsuitable for designation as Local Green Space. Some of them are already protected as they are part of Ware Town Council grounds:

- 1. Amberley Green, off Quincey Rd.
- 2. Area in front of the housing blocks Between 68 Tower Road and Tower Road
- 3. The Pastures fields
- 4. Rough Ground below Church Field and The Hyde
- 5. Rough Ground between The Hyde and Wengeo lane
- 6. Priory Gardens
- 7. Priory Bowling green
- 8. Amwell End, River Lee corner
- 9. Windmill Field
- 10. Beacon Road Garden

High Risk of Development: These are considered to be at higher risk of loss as a result of development, due to recent development on very similar-sized areas. However they are unsuitable for LGS protection as they are not considered to meet the criteria for being demonstrably special:

- 1. Green Between Pope Row and Heath Drive
- 2. King George Rd Allotments
- 3. Presdales Court Green
- 4. The twogGreens by 3 Presdales Drive
- 5. Peters Wood Hill green

Unclassified: The privately owned Ware Youth FC grounds is located partially in Ware Town and Wareside council areas. As such it is partially outside the Ware Neighbourhood Plan area and also the Ware N&E development area. There is a possibility that it may move and be absorbed into future playing ground areas within the Ware N&E development. For all these reasons it's unsuitable for LGS protection.

Playgrounds & Community Spaces suitable for LGS: The remaining areas are considered to be suitable for LGS protection as they meet the criteria as set out in the NPPF.

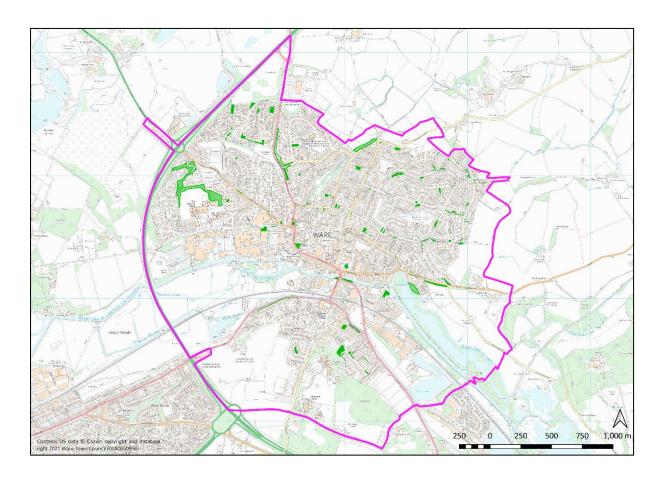
- 1. Lady Margaret Gardens (playground area and open space)
- 2. The Bourne
- 3. King George Fields
- 4. Lower Bourne Gardens
- 5. The Pastures
- 6. Priory Playgrounds
- 7. Grange Gardens Green

- 8. Buryfields
- 9. Widbury Hill Allotments
- 10. Plaxton Way
- 11. King George Road Allotments

Additional green space in the town

There are numerous small patches of green space around the town. An example is the corner of Upper and Lower Clabdens. These are too small for specific LGS protection. However any development or infill should be resisted. The local community should be encouraged to take responsibility for improving them, for instance as small gardens, wild flower meadow or community growing spaces.

The Baldock Street roundabout area is a fine example of this where the "Ware In Bloom" group maintain garden displays in the middle of the roundabout and surroundings beds and verges.



APPENDIX B VENUES OFFERING SHARED SPACE IN WARE

Community Buildings

Many of the below are used on a regular basis by local Scout and Guiding groups and pre school organisations:

936 (Hertford and Ware) Air Training Corp Broadmeads	Uniformed organisation	
Age Concern Hall Priory Street	Community Centre	Hall and rooms for hire.
Allenbury's Sports and Social Club Harris Lane	GSK Sports Centre	Halls and rooms for hire for various events.
Broadmeads Scout HQ 3 rd Ware	Uniformed Organisation	Used by Guiding as well. Hall may be hired for meetings /events / weddings etc.
Christ Church New Road	Community Centre	Church Hall may be hired for meetings /events
Church of the Sacred Heart of Jesus & St Joseph (RC) King Edward Road.	Community Centre	Church Hall may be hired for meetings /events
Great Amwell Scout HQ. London Road.	Uniformed Organisation	Used by Guiding as well. Hall may be hired for meetings /events / weddings etc.
Church of St Mary the Virgin Church Street.	Community Centre	Church Hall may be hired for meetings / events.
Leaside Methodist & United Reformed Church & Community Centre East Street	Community Centre	Church Hall may be hired for meetings / events. Pre school uses premises.
Larkspur Primary School Tower Road.		Used by Emmanuel Shared Church
Hale Rugby Club Hoe Lane	Community Centre	Rooms may be hired for meetings / events weddings and sports such as squash
Place House East street	Community Centre	Rooms may be hired for meetings and events.
Poles Lane Scout HQ 2 nd Ware Scouts Poles Lane	Uniformed Organisation	Used by Guiding as well. Hall may be hired for meetings /events / weddings etc.
Royal British Legion	Community Centre	May be hired for meetings / events

Southern Maltings Community Centre Kibes Lane	Community Centre	Arts and crafts, Hire facilities for weddings and parties etc
Springs Christian Fellowship New Road	Community Centre	
The Priory	Town Council premises	Rooms may be hired for weddings / meetings / events
Ware Bowls Club	Community Centre	
Ware Christadelphians Church Street	Community Centre	
Ware Drill Hall Amwell End	Community Centre	Hire facilities for sport activities, dog training, weddings and parties
Ware Library	Community Centre	Small room for hire
Ware Museum High Street	Community Centre	Culture
Ware Pentecostal Community Church Chauncy School	Community Centre	
Woodson Park Wadesmill Road	Sports Centre	Hire facilities for meetings, weddings and parties

Public Houses

There are 20 public Houses in Ware some of whom rent out rooms for meetings or for bed and breakfast:

Jacoby's (Mexican)	Upstairs room for meetings	
Tudor Sq		
The Angel	Room available for meetings/ events	
Star Street		
The Brewery Tap	Downstairs room for meetings	
The Mixer	Upstairs rooms for meetings/events	
Baldock Street		
The Old Bulls Head	Allows part of the ground floor to be used for	
Baldock Street	meetings.	
The Rifle Volunteer	Bed and breakfast	
New Road		
The Saracen's Head	Basement room for meetings / events	
Bridge Street		

Schools

Chauncy School	Mixed Secondary School	Hall and rooms for hire.
Park Road		
Christ Church Primary School	Primary School	Hall and rooms for hire.
Bowling Road.		
Kings Hill Infant School	Infant School	
Heath Drive		
Larkspur Primary School	Primary School	Hall and rooms for hire.
Tower Road.		
Middleton School	Primary Special Needs School	
Monkey Puzzle Day Nursery	Pre school	
Homefield Road		
Pinewood School	Special Needs School	
Hoe Lane		
Presdales School	Secondary Girls School	Hall and rooms for hire.
Priors Wood School	Primary School	Hall and rooms for hire.
Cozens Road		
St Mary's C of E Primary School	Primary School	Hall and rooms for hire.
Bowling Road		
Sacred Heart Catholic Primary	Primary School	Hall and rooms for hire.
School		
Broadmeads		

APPENDIX C DEFINITIONS OF ACCESSIBLE TOILETS

Definitions taken from: https://www.independentliving.co.uk

Changing Places are designed so that they are completely accessible and provide sufficient space and equipment for people who are not able to use the toilet independently. They must be an extra facility, in addition to the accessible toilets for independent use.

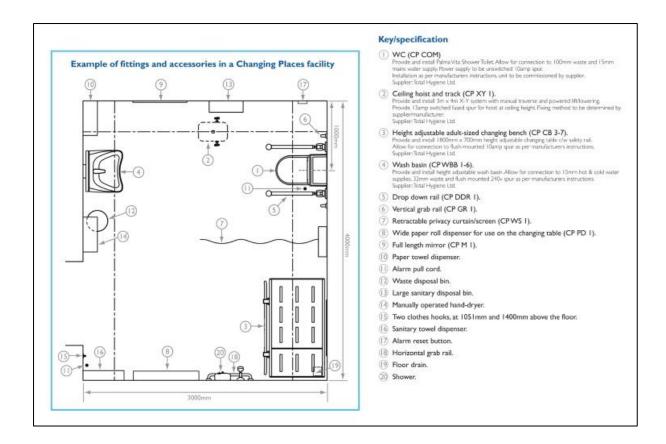
To start, there must be adequate space in a Changing Places: three metres by four metres is the recommended minimum, with a ceiling height of at least 2.4 metres.

Equipment that should be included:

- **Changing bench**, adult sized (minimum 1800 mm long by 800 mm wide). This should be height adjustable, and can either be freestanding or wall-mounted.
- **Hoist** providing access between changing bench, basin and toilet. Ideally, ceiling or wall mounted, but a mobile hoist is acceptable if a track-mounted lifter is not possible. Hoist should comply with BS EN ISO 10535.
- **Toilet** must be a peninsular installation, with at least one metre of clear space on each side. It can be an automatic wash and dry toilet or a standard manual one, and in either case, the seat height should be 480 mm.
- Washbasin, which can be a standard model, or height adjustable. If it can't be adjusted in height, it should be fitted at between 720 and 740 mm from the floor.
- Curtain or screen to provide privacy for the user and carer(s)
- Non-slip flooring
- Wide tear-off paper roll in a dispenser close to the changing bench
- Large waste bin for disposing of pads, etc

These features are to be included with those of a standard accessible toilet:

- Grab rails where appropriate to provide necessary support
- Emergency alarm to summon help if necessary. Make sure that the red cord always hangs loose so that it can be used immediately.



Relevant British Standard for Changing Places

Update July 2020: Changing Places to be compulsory, rather than simply desirable

Building Regs and British standards updated at the beginning of 2018

A Changing Places toilet is 'desirable' under Building Regulations Approved Document M and BS8300:2009 for all new build and refurbishment projects involving buildings to which numbers of the public have access.

A new clause has been added to the guidance, concerning the types of buildings that should include these facilities. This specifies visitor attractions, such as theme parks, monitored beaches and parks. Faith centres have been added, and the retail clause has been extended to include large commercial retail premises.

The standards say that "Changing Places toilets should be provided in larger buildings and complexes, such as:

- a. major transport termini or interchanges, e.g. large railway stations and airports
- b. motorway services
- c. sport and leisure facilities, including large hotels
- d. cultural centres, such as museums, concert halls and art galleries and faith centres
- e. stadia and large auditoria
- f. large commercial retail premises and shopping centres
- g. key buildings within town centres, e.g. town halls, civic centres and main public libraries
- h. educational establishments

i. health facilities, such as hospitals, health centres and community practices j. other visitor attractions, such as theme parks, monitored beaches and parks"

The Changing Places Standard is based on the BS8300:2009. The requirements listed above should not be regarded as a substitute for the comprehensive information included in the British Standard.

Information on standard features needed in an accessible toilet is published in Approved Document M (England), Document T (Scotland), Document R (Northern Ireland) of the Building Regulations.